

Public Hearing

Community Development Block Grant & HOME Program Funds

April 5, 2021

Estimated Funding 2022-2023

CDBG	\$ 290,000.00
HOME Program	\$ 150,000.00
Program Income	\$ 25,000.00
TOTAL	\$ 465,000.00

What types of activities are eligible?

Priorities *

- Owner-Occupied Housing Rehab
- Emergency Rehabilitation
- Acquisition/Rehabilitation for homeownership - vacant/abandoned/foreclosed
- Sidewalks / Public Infrastructure / Park Improvements
- Public Services (15% cap)

*2020-2024 Consolidated Plan

Next Steps

Public Services Applications due April 19, 2022 (Applications are available online through the City's website, call (704) 638-5324 for any questions)

Public Input Meeting

- March 30, 2022 4:00pm- 5:00pm (Virtual)
- Link on City's website to register

Public Hearing, Council will consider budget and action plan at a subsequent meeting

For More Information:

Community Planning Services 132 N. Main Street (704) 638-5324 candace.edwards@salisburync.gov

Salisbury City Council Agenda Item Request Form



Please Select Submission Category: 🗌 Public 🗌 Council 🗌 Manager 🖾 Staff
Requested Council Meeting Date: 04/05/2022
Name of Group(s) or Individual(s) Making Request: Community Planning Services
Name of Presenter(s): Teresa Barringer, Development Services Manager
Requested Agenda Item: CD-07-2021 Dollar General – Corner of Old Mocksville Rd and 7 th Street Ext., Parcel ID 325 005
Description of Requested Agenda Item: CD-07-2021 Request to subdivide and rezone approximately 1.67 acres of a 4.44 acre parcel at the corner of Old Mocksville Rd and 7 th Street Ext., (PID 325 005) from Neighborhood Mixed-Use (NMX) with a General Development Overlay (GD-A) to Corridor Mixed-Use (CMX) with a Conditional District (CD) Overlay to request an exception of the Land Development Ordinance as permitted by Section 15.23.
Attachments: Xes INo
Fiscal Note: (If fiscal note requires approval by finance department because item exceeds \$100,000 or is related to grant funds, please fill out signature blocks for finance at bottom of form and provide supporting documents)
Action Requested of Council for Agenda Item: (Please note if item includes an ordinance, resolution or petition) Council to consider adopting an ordinance to rezone the subject parcel as requested.
Contact Information for Group or Individual: Teresa Barringer, tbarr@salisburync.gov, 704-638-5210
Consent Agenda (item requires no discussion and will be voted on by Council or removed from the consent agenda to the regular agenda)
Regular Agenda (item to be discussed and possibly voted on by Council)
FINANCE DEPARTMENT INFORMATION:
Finance Manager Signature Department Head Signature
Budget Manager Signature

****All agenda items must be submitted at least 7 days before the requested Council meeting date***

For Use in Clerk's Office Only

Salisbury City Council Agenda Item Request Form



Approved

Delayed

Declined

Reason:



Planning & Zoning Analysis

CASE NO.	CD-07-2021
Project Title:	DOLLAR GENERAL
Petitioner(s)	Teramore Development, LLC
Owner(s) Representative(s)	Belle Realty Development Co
Address	Corner of Old Mocksville Rd and 7th Street Ext.
Tax Map & Parcel(s) Size / Scope Location	325 005 Approximately 1.679 acre parcel Corner of Old Mocksville Rd and 7 th Street Ext.
PETITIONER REQUEST	
Request: Staff Comments:	Petition proposes to rezone from Neighborhood Mixed Use (NMX) with a General Development Overlay (GD-A) to Corridor Mixed Use (CMX) and establish a new Conditional District (CD) Overlay to allow for the development of a general retail building of 10,664 sq. ft. with proposed exceptions to the building design criteria and inter lot connectivity. Any property that falls within a General Development Overlay is subject to Council approval. The current zoning of NMX does not permit general retail greater than 10,000 sq. ft.
	 The current parcel (Tax Map 325 PID 005) of 4.44 acres will be subdivided into two (2) lots before development of the site. The parcel created for this project will utilize 1.67 acres, while the remaining portion of 3.352 acres will remain undeveloped. Staff identified that spot zoning is not an acceptable practice. However; the petitioner wanted to pursue by adding a condition to the proposal noting (CMX) rezoning restricted to proposed general retail use only; no other (CMX) uses permitted. The proposed base district zoning change is only for the purpose of requesting the additional 664 sq. ft. needed for the proposed building model for the specific use to include fresh produce and a larger line of groceries. During the initial Planning Board courtesy hearing held on February 8, 2022, there were questions regarding the history of the (NMX) zoning being in this location. Per the minutes (included in packet), the petitioner for that rezoning, Rodney Queen, requested a rezoning on February 4, 2003 from R-8



Planning	&	Zoning	Analy	ysis
----------	---	--------	-------	-------------

Single Family-8 Residential to B-RT Retail Business with a General Development Overlay (GDA) with Council voting unanimously to approve. During the February 8, 2022 courtesy hearing, Planning Board voted 4-3 to recommend approval citing consistency the Vision 2020 Comprehensive Plan.

Staff was notified by a citizen of an error on the zoom link that was provided for the adjoin notice of the February 8, 2022 Planning Board Meeting after meeting had occurred resulting in the need for a second courtesy hearing which was held on February 22, 2022. However; after much discussion and concerns regarding an increase of tractor trailer deliveries on the narrow road of Old Mocksville Road and 7th Street Extension, concerns of inconsistency with the Vision 2020 Comprehensive Plan, the spot zoning of Corridor Mixed Use (CMX), and a petition with an estimated 483 citizens against the proposal – the Planning Board voted unanimously to recommend denial of the petition.

No. The current (NMX) zoning with a (GD-A) Overlay requires any request for development follow the legislative process. Due to the base zoning district prohibiting general retail greater than 10,000 sq. ft., the petitioner opted to request a change to the zoning to (CMX) and create a (CD) Overlay to request exceptions to the building design criteria and inter lot connectivity as allowed by the LDO Section 15.23.

Base Zoning District Descriptions <i>Existing:</i>	NMX: Neighborhood Mixed-Use
Proposed:	CMX/CD: Corridor Mixed-Use with a CD Overlay
Development Type:	One (1) building with 10,664 sf of retail space.

CHARACTER OF AREA

Is the use permitted in the base Zoning without the Conditional

District Overlay?

Overview:

The 1.679 acre site includes one parcel



Surrounding Land Use(s) & Zoning:

Location	Existing Land Uses	Existing Zoning
North of area	Vacant / Residential	NMX / GR6
East of area	Residential	GR6
South of area	Restaurant	NMX
West of area	Residential	GR6

INFRASTRUCTURE & CIVIC/COMMUNITY FACILITIES

Public Schools:	Elementary: Middle: High:	Elizabeth Koontz Elementary Southeast Middle School Jesse Carson High School
Fire District:	City of Salisbury	Station 3 (1604 W Innes Street.)
Utilities Water & Sewer:		n is adjacent to the Old Mocksville Road e; the developer is proposing to extend the e site
Transportation		
Transit:		Transit Route 3 near the intersection of W. Statesville Blvd. is the nearest transit
Property Access(s):	Vehicular access t ingress / egress of	to the site will be via one access point of f of 7 th Street
Public Improvements:	serve the property	Il be extending public sanitary sewer to y. Due to the topography and no connecting ystem, the developer is proposing to pay f installation.



COMPREHENSIVE & AREA PLANS	
Applicable Plans:	Vision 2020 Comprehensive Plan
Applicable Policies & Objectives	
Policy N-7:	N-7: Appropriately located, designed and scaled stores and services providing basic necessities to residents of the city's older neighborhoods shall be encouraged.
	The proposal is located on the corner of Old Mocksville Road and the 7 th Street Extension adjacent to another commercial property. The use will provide basic household and grocery needs to the surrounding neighborhoods.
Policy C-26:	C-26: Neighborhood serving businesses shall be designed at a residential scale and character.
	The proposed scale and architectural design is compatible with the surrounding neighborhood.
TRC & PLAN REVIEW	
TRC Meeting:	This proposal was presented to Technical Review Committee (TRC) at their regular scheduled meeting on December 16, 2021. The TRC recommended approval contingent upon revising plans to address comments. The petitioner made the required changes by requesting alternate design exceptions as allowed per Section 15.23 of the Land Development Ordinance and by changed the base zoning from (NMX) to (CMX).
Conditional District Alternative Design Request(s)	
LDO Chapter 5 Building Types & Standards	Section 5.11.A.1 Windows and Doors: The first floor street–facing elevations shall include transparent windows and doors arranged so that the uses inside are visible from and accessible to the street on at least 40% of the length of the first floor building elevation along the first floor street frontage.



LDO Chapter 10 Parking

Planning & Zoning Analysis

Due to the floorplan of the general retail store having coolers and product racks; the petitioner is requesting an alternate design for the standard windows to be opaque while the transoms and entry doors and windows will be transparent. The intent is to conceal the back of the coolers and racks from street view.

Section 5.17 identifies a maximum front setback of 75 ft for a commercial building

The petitioner is requesting an exception to allow a 96.31 front setback from the 7th Street frontage as an alternate design.

Section 10.6.A: Where a connection is required, a minimum of two (2) connection stubs shall be provided to adjoining property; however, if the subject site access two (2) or more streets, only one (1) interlot connection stub shall be provided to the adjoining property.

The petition is requesting an exception to allow only one (1) interlot connectivity point due to only one parcel being adjacent.



The Salisbury Planning Board held a virtual meeting on Tuesday, February 22th 2022, at 4 p.m. with the following being present:

GUESTS: Michael Fox, Dionne Brown, Ken Miller, Justin Church, Eva Nelson, Diane Fisher, Aaron Towns, Richard Kirkland, and Ben Fisher; Adam Fiorenza, Woody Coley, Christopher Kouri, Yolanda Brisco, Greg Welsh.

PRESENT: John Struzick, Tim Norris, John Schaffer, Bill Burgin, Dennis Rogers, Jayne Land, P.J. Ricks, Jon Post, and Yvonne Dixon

STAFF: Teresa Barringer, Elizabeth Burke, Graham Corriher, Hannah Jacobson, and Emily Vanek

WELCOME GUESTS AND VISITORS

John Schaffer, Chair, called the Planning Board meeting to order at 4 p.m. on 2/22/2022

STAFF PRESENTATION CASE NO. CD-07-2021 DOLLAR GENERAL Petitioner(s): Daniel Almazan (applicant); Teramore Development, LLC Property Owner: Belle Realty Development Co. Parcel(s): 325 005 Current Zone: Neighborhood Mixed- Used (NMX)

Rezoning Request

Request to rezone (1) parcel, 325 005; from Neighborhood Mixed Use (NMX) / GD-A Overlay to Corridor Mixed Use (CMX) with a Conditional District Overlay (CD).

Applicable Policy

Vision 2020

Policy N-7: Appropriately located, designed and scaled stores and services providing basic necessitates to residents of the city's older neighborhoods shall be encouraged.

Policy C-26: Neighborhood serving businesses shall be designed at residential scale and character.

DISCUSSION

Mrs. Barringer conducted a staff presentation to provide the details and purpose of the case; listing the exception requests:

- Allow the front setback to exceed the maximum by right 75ft setback associated with LDO Chapter 5
- Allow one inner lot connectivity point rather than the two required by LDO Chapter 10
- Allow opaque windows along the street façade to vary from LDO Chapter 5

Mr. Schaffer mentioned this case, again, is requesting spot zoning with in an existing spot zone. As requested from the board previously, Mrs. Barringer discussed the history of the existing zoning and associated cases for background and clarification. The board and staff then discussed the difference in previsions regarding NMX and CMX. Mrs. Barringer also confirmed that the plans will have a condition listed to keep NMX development restrictions if the CMX rezoning request is accepted. The board and Mrs. Barringer discussed the petition from the surrounding community.

Mr. Norris inquired about future road development and Mrs. Barringer responded that she is not aware of any future plans for road improvements and that this project did not require a Traffic Impact Analysis or road improvements from NCDOT due to the projected low volume traffic increase if the Dollar General were to proceed. The board expressed their concerns related to the minimum amount of space (road/lane width) provided on the road for the additional tractor trailer traffic with little room for error, in addition to the already present sense of unsafe conditions on Old Mocksville Rd.

Ms. Ricks inquired about what the notification radius was for the surrounding areas and if there was any feedback from the surrounding commercial business owners. Mrs. Barringer responded that notifications were mailed to properties within 250 ft. of all boundaries of the property including the commercial businesses in reference, but no input was provided from said businesses.

Mr. Michael Fox, law offices located at 400 Bellemeade, Suite 800, St Greensboro NC 27401, introduced the team associated with Daniel Almazan (applicant) and Teramore Development, LLC team. Mr. Almazan, applicant representative, presented the specifics regarding the site selection, new store's intent, layout, and the purpose of the rezoning and conditional district request. Mr. Almazan explained the main intent is to bring fresh produce to the area that the standard Dollar General stores do not provide and within a convenient distance/ drive time.

Ms. Dionne Brown, located at 4600 Marriot Dr Raleigh NC 27612, with Davenport Engineering, presented a technical memorandum related to traffic impacts because it was mentioned by the community as a concern. Mrs. Brown mentioned, that based off the data collected, the roads' existing conditions would not be heavily impacted regarding additional traffic. Ms. Brown mentioned the only request regarding the roads is that the site access be located 100 ft away from the intersection. There was additional discussion regarding road lane widths, existing traffic, and

projected traffic related to the Dollar General. Mr. Justin Church, located at 1520 Meadow view Dr Wilkesboro NC 28697, provided insight and clarification regarding the steps Dollar General took to ensure that the necessary research, applicable specifically to said site, was conducted to ensure all requirements and concerns were addressed.

Mr. Ken Miller, located at 13801 Reese Blvd W Huntersville NC 28078, spoke in regard to potential crime issues brought up during the community meeting. Mr. Miller stated that, based on other Dollar Generals and similar retail stores, there would be no significate crime impacts compared to the existing crime in the area. The board and Mr. Miller discussed the difference between larceny and robbery for clarification of the data provided by Mr. Miller's study and proceeded to discuss the researches findings regarding crime and road safety.

Mr. Richard Kirkland, land appraiser located at 9408 Northfield Ct Raleigh, NC 27603, explained that all existing Dollar Generals are within and/or near residential areas with no impacts, negative or positive, to surrounding land values. He also stated that, Dollar Generals are usually a harmonious use to residential areas and proceeded to explain how the proposed use is harmonious to the specific site in discussion.

Mr. Fox reiterated and closed out what the project representatives discussed and stated that all comments that were able to be addressed were addressed through studies and research.

Mr. Ben Fisher, located at 215 Sells Rd Salisbury NC 28144, spoke as a concerned local resident. Mr. Fisher stated that he is for sustainable smart growth but that the Dollar General does not meet that definition. He also mentioned that the proposed use does not meet vision 2020.

Ms. Eva Nelson, located at 101 Sterling Ct, reiterated that she is in favor of responsible growth and development that is safe and secure. She does not believe the proposed Dollar General meets responsible growth, development, or the intent of Vision 2020 for neighborhood business development.

Ms. Susan Cloninger, located at 2100 7th St Ext., discussed the current hazards of the road she resides on. She does not believe the Dollar General will be a benefit the community, but escalate the lack of safety.

Mr. Joseph Trainer, located at 126 Sterling Ct, expressed his concerns related to current road conditions and how it is unsafe. He explained that the infrastructure does not support the various modes of transportation currently so he is unsure how it will support the additional traffic from tractor trailers for the Dollar General.

Mr. Robert Timberlake, located at 615 Trexler Loop, discussed the absence of need for another Dollar General or grocery store in the area. He also wanted to reiterate the previous discussion stating that the road is difficult to drive on with a standard motor vehicle let alone a tractor trailer. He also mentioned that he is for responsible growth within the city, but the Dollar General is not a part of that.

Ms. Susan Coole, 26 Polo Dr, further expressed her concern for the safety on old Mocksville road. She stated that there is enough room for two cars to pass each other safely, but there are no shoulders and a deep drop off each side. There is no place to pull over or move out the way for larger vehicles and has already caused multiple accidents. Ms. Coole does not support the Dollar General or additional traffic that comes with it.

Ms. Diane Fisher, located at Eleven N Rd, expressed her concern of the drastic shift that is being proposed for the property. She discussed how the request does not meet the intent of Vision 2020 and her lack of support for the Dollar General development. Ms. Fisher also highlighted that the case is spot zoning and strongly effects the surrounding areas.

Mr. Aaron Towns, located at 101 Rugby Rd, shared his concerns regarding the road safety and the potential increase of commercial traffic.

Mr. Fox mentioned that the Dollar general would bond out the curbs and gutters work through the city. Mr. Rogers asked about the water and sewer costs and Mrs. Barringer stated the developer would pay for the full cost of the required sewer extension and any associated taps.

Ms. Land inquired about sidewalks and Mrs. Barringer responded that due to site specific restrictions the developer took the option to pay-in-lieu. Ms. Dixon and staff discussed food deserts compared to food oasis and asked for that to be considered.

Ms. Land further expressed her concern for the spot zoning. Mrs. Barrigner highlighted that the applicant was made fully aware of the opposing view of spot zoning along with other possible considerations prior to bring the case to the board and the applicant requested to proceed.

Mr. Burgin and Mr. Post mentioned the intent of the existing zone and the input of the community showing that the development may not benefit the surrounding area if the community does not support it. The board further discussed the spot zoning, the other zoning options, and the compatibility of each.

MOTION

Mr. Struzick made a motion to deny the CD-07-2021 Dollar General case due to the various safety concerns and the case's inconsistency with the intent of Vision 2020. Second by Mr. Post. All voted AYE.

Mr. Rogers made a motion to continue after 7:00. Mr. Struzick Second. All voted Aye. The meeting proceeded with community input.

CASE NO. Z-01-2022 HARRISON RD

Petitioner(s): Adam Fiorenza (petitioner) Property Owner: Edwards Timber Co Inc. Parcel(s): 450 001 Current Zone: General Residential (GR-6)/ Heavy Industrial (HI)

Rezoning Request

Request to rezone (1) parcel from General Residential (GR-6) / Heavy Industrial (HI) to General Residential (GR-6)

Applicable Policy

Vision 2020

"Housing" Vision Statement: We see a multitude of housing choices, ranging from single-family homes, to townhouses, to garage apartments, to apartments over downtown shops or the neighborhood corner store. We see neighborhoods with several different well-designed housing types for all incomes where the elderly, young families, singles and others share experiences and help one another.

Policy N-18: As new neighborhoods are developed, a mixture of housing types/sizes/prices shall be encouraged within the bounds of each neighborhood planning area.

DISCUSSION

Ms. Burke conducted a staff presentation to provide the details and purpose of the case. The board and Ms. Burke discussed the existing zoning and surrounding areas. Ms. Burke wanted to highlight that the lot already exists as majority residential zoning and the request is to clean up the split zoning. She also mentioned that although there is no transition zone between the residential and heavy industrial zoning, landscaping provisions will apply for buffer purposes. Mr. Burgin inquired about existing infrastructure and if it was installed with the intent for heavier development such as heavy industrial. Mrs. Barringer stated that this area does not have the larger mains that are normally associated with heavier development. Mrs. Barringer also mentioned that the existing heavy industrial site currently meets the setback provisions of the LDO if the request was approved. Staff also mentioned the developers will be voluntarily annexing in. The board and staff further discussed the city limits and ETJ limits.

Mr. Fiorenza further explained the projects intent and discussed the lots existing conditions such as wet lands and other site specific restraints.

MOTION

Mr. Burgin made a motion to approve the Z-01-2022 Harrison Rd case as submitted, meeting the intent of Vision 2020. Second by Ms. Ricks. All voted AYE.

CASE NO. Z-02-2022 HENDERSON GROVE CHURCH RD

Petitioner(s): Woody Coley; Trammel Crow Company

Property Owner: Thomas Eller, Steve Safrit, Barbara Safrit, Evelyn Fowler (owners); Nancy Shue (owner)

Parcel(s): 407 014, 015

Current Zone: Rowan County zoning I-85 Economic Development District-Corporate Park District (85-ED-3)

Μ

Rezoning Request

Request to rezone (2) parcels from Rowan County zoning I-85 Economic Development District-Corporate Park District (85-ED-3) to City of Salisbury zoning Light Industrial (LI)

Applicable Policy

Vision 2020

Policy I-8: The Interstate 85 corridor, including the roadways feeding into the interstate, shall be a focus of coordinated land use policy and capital investments for the development of quality industry.

DISCUSSION

Ms. Burke conducted a staff presentation to provide the details and purpose of the case. Mr. Post and Ms. Burke further discussed the intent of the proposal for clarification. Mr. Schaffer inquired about notices and Ms. Burke confirmed that the typical 250 ft adjoined notices were mailed out and a community meeting was also held by the petitioner. The board and staff discussed the conversations that took place during the community meeting and the outcome/ effectiveness. Ms. Burke and Ms. Land discussed the county and city's definitions of Light Industrial.

Mr. Ricks made a motion to continue the meeting for the remainder of the items. Mr. Struzick Second. All voted Aye. The meeting proceeded with community input.

Mr. Coley introduced his team and the intended buyer, Trammel Crow Company. Mr. Kouri provided further insight on the intent of the rezoning and Mr. Welsh presented the proposed project, if the rezoning were to get approved. He explains the project's compatibility with the surrounding area and site specific details related to future development. Mr. Coley presented renderings illustrating the potential site layout and discussed the benefits of Trammel Crow Company for the community.

Mr. Schaffer inquired about possible mitigations for environmental impacts. Mr. Coley expressed that for the nature of a light industrial development, the Trammel Crow site would be considered low impact. Mr. Coley further explained that due to the restrictions associated with wetlands, a lot of the site will consist of vegetation to serve a buffers.

Mr. Rogers inquired for clarification that the intended use would be sales and distribution. Mr. Coley confirmed that the intended tenant would be in the sales and distribution business, but that there are no recognized potential tenants at this time.

MOTION

Mr. Rogers made a motion to approve the Z-02-2022 Henderson Grove Church Rd case as submitted, meeting the intent of Vision 2020. Second by Ms. Ricks. All voted AYE.

CASE NO. CD-02-2022 210 LUMBER ST Petitioner(s)/ Property Owner: Franco Goodman, Goodman Millwork, Inc. Parcel(s): 018 005 Current Zone: Light Industrial (LI)

Rezoning Request

Request to rezone (1) parcel from Light Industrial (LI) to Light Industrial (LI) with a Conditional District Overlay (CD) for an addition to existing building.

DISCUSSION

Mr. Burgin recused himself from case CD-02-2022 210 Lumber St as he is assisting with the proposal.

Mrs. Barringer conducted a staff presentation to provide the details and purpose of the case. She explained the intent of the conditional district is to allow a 2.82 ft setback in a district that allows either 0 or 4 ft. The alternate design condition is being requested so that the new proposed paint booth addition can be aligned with the existing paint booth that was constructed prior to the LDO code.

Mr. Burgin provided insight on the project and background of the request for clarification on why the case is being presented to the board.

Ms. Land stated the request appears to be reasonable due to existing conditions.

MOTION

Ms. Land made a motion to approve the CD-02-2022 Henderson Grove Church Rd case as submitted, meeting the intent of Vision 2020. Second by Ms. Ricks. All voted AYE.

OTHER BUSINESS

ADJOURN 7:35

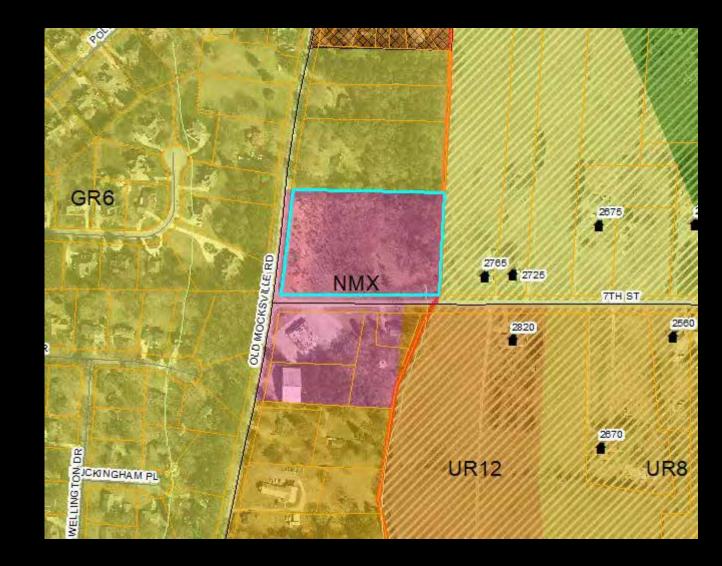
John Schaffer, Chair

able cample Sheighla Temple, Secretary

<u>CD-07-2021:</u> DOLLAR GENERAL PID: 325 005

Petitioner: Teramore Development, LLC <u>Representatives</u>: Daniel Almazan <u>Property Owners</u>: Belle Realty Development Co.





Petition CD-07-2021

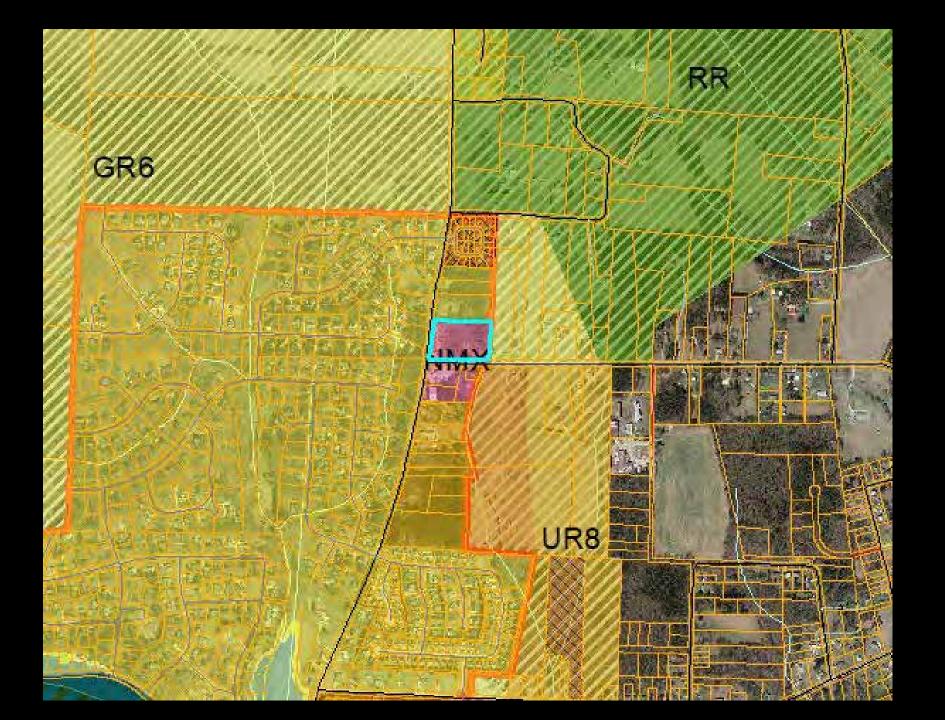
Current Zoning

Neighborhood Mixed Use (NMX)

Proposed Zoning

Corridor Mixed Use (CMX) / CD Overlay

Proposed development for the construction of a Dollar General store on a subdivision of an undeveloped parcel.



TIMELINE AND HISTORY OF NMX ZONING

02.04.2003 - The 5.65 acre property at the northeast corner of Old Mocksville Road and Seventh Street extension identified as **Tax Map 325 Parcel 005** was petitioned by a developer for a rezoning from R-8 Single Family-8 Residential District to B-RT-S Retail Trade with a GD-A General Development Overlay. City Council voted unanimously to approve.

Uses Permitted in B-RT:

Car Detailing Car Rentals Coin Operated Gaming Emergency Services Fire Stations Retail Florist or Garden Shops Funeral Homes Lawn Mower/Small Engine Repair Household Equipment Repair Locksmith or Gunsmith Motorcycle/Mope Sales & Service Optical Services Pet Shops Photocopying/Printing Services Public Utility Rent-to-Own Stores Gas Station Tailor/Dressmaking Shop Video Stores Bakery

ZONING TIMELINE CONTINUED

01.01.2008 – Adoption of the Land Development Ordinance

The subject parcel zoning converted from:

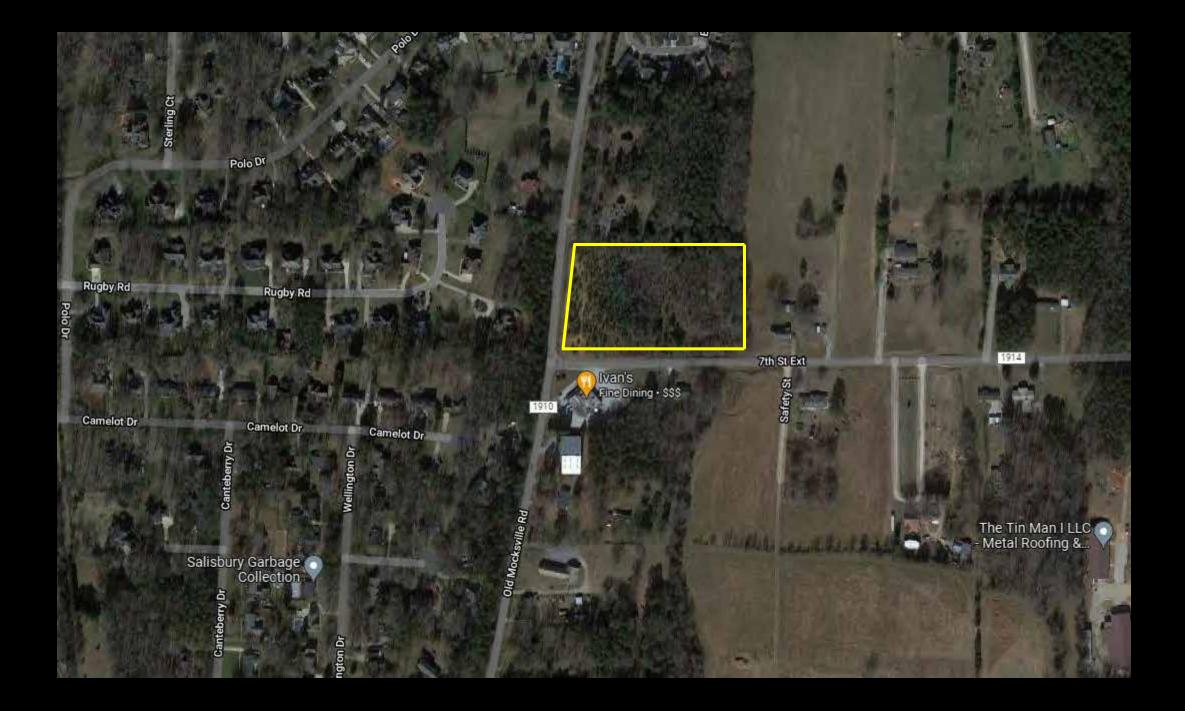
B-RT with GD-A Overlay _____ Neighborhood Mixed Use (NMX) while maintaining the GD-A Overlay.

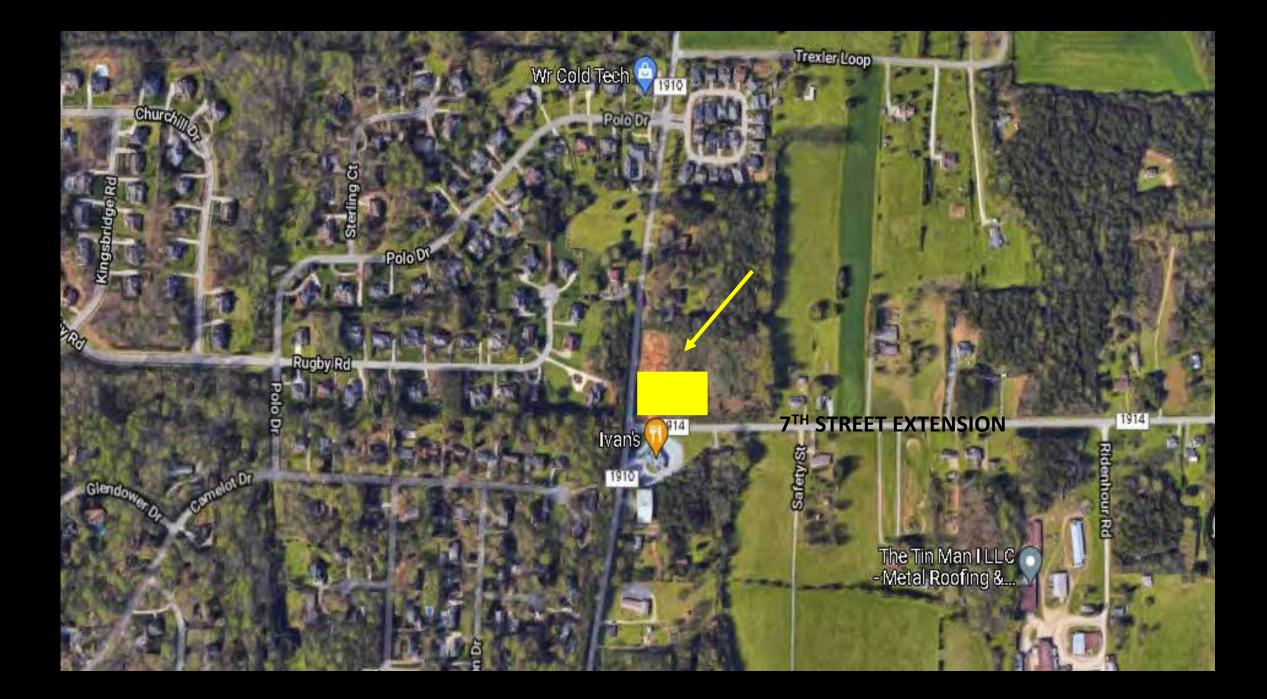
Uses Permitted in NMX:


Single Family Residential Multi Family Residential **Family Care Home Housing Service for Elderly** Bed & Breakfast Inn **Animal Services Financial Services Business Support Services** Child Care **Community Service Org Drive-thru Service**

Funeral Home Group Care Facility Government Services Laundry Services **Medical Clinic** Post Office **Professional Services Residential Treatment** Studio **Minor Vehicle Services ABC Store**

Auto Parts Sales Bar/Tavern/Nightclub **Gas Station** General Retail (up to 10,000 sq ft) Restaurant **Community Facility Meeting Facility Recreation Facility** Theater







Arrista extent
 An extension of the second extension of the second extension
 An extension of the second extension of the second extension
 An extension of the observation of the second extension
 An extension of the observation of the second extension
 An extension of the observation of the second extension
 An extension of the observation of the second extension
 An extension of the observation of the second extension
 An extension of the second extension

Control and a complete complete an encounter of the second of the second rest in the second of the second rest in the second

and a stand of the	
B. COM. Manufactor and Social Activity There's contract process and a contract to the annual or	٥.
Jerofa Tarris break accilence al agence.	
41. HOST INVENTIGATION ON A MARKEN PARTY PARTY	
AL ACCOMPANY INTO INCLUSING A AND A	
ALL DARPHONE ANY COMPLEX CALLER AND ADDRESS TO ADDRESS.	
 International Property Comparison (Control of Control of Control	

100

L. Landrack and P. Karda A. Streemen Induction.
 L. Landrack M. Landra and M. Landrack M. Landr

In a state of the Physical Control of Control Physical Control (2014).
In a state of the Physical Control of The State State of Control Control of The Physical Cont





SITE PLAN

10100

Constant of the

1.48 22

C101

100.000

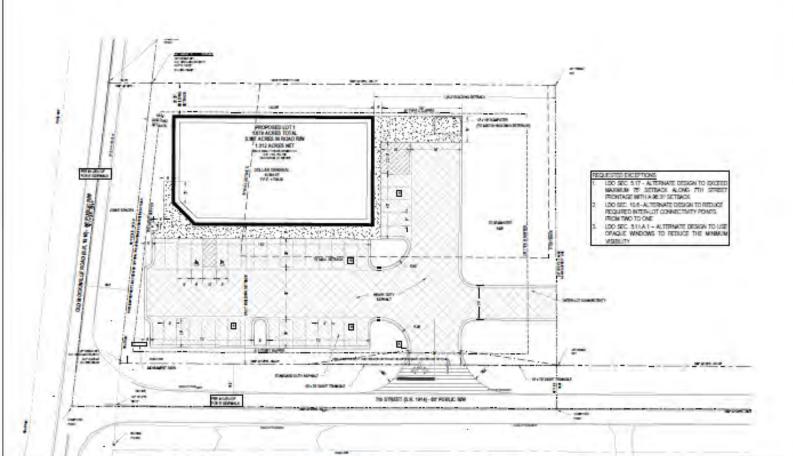
TERMORE DEVELOPMENT, LLC.

PRIVATE PLA


3678

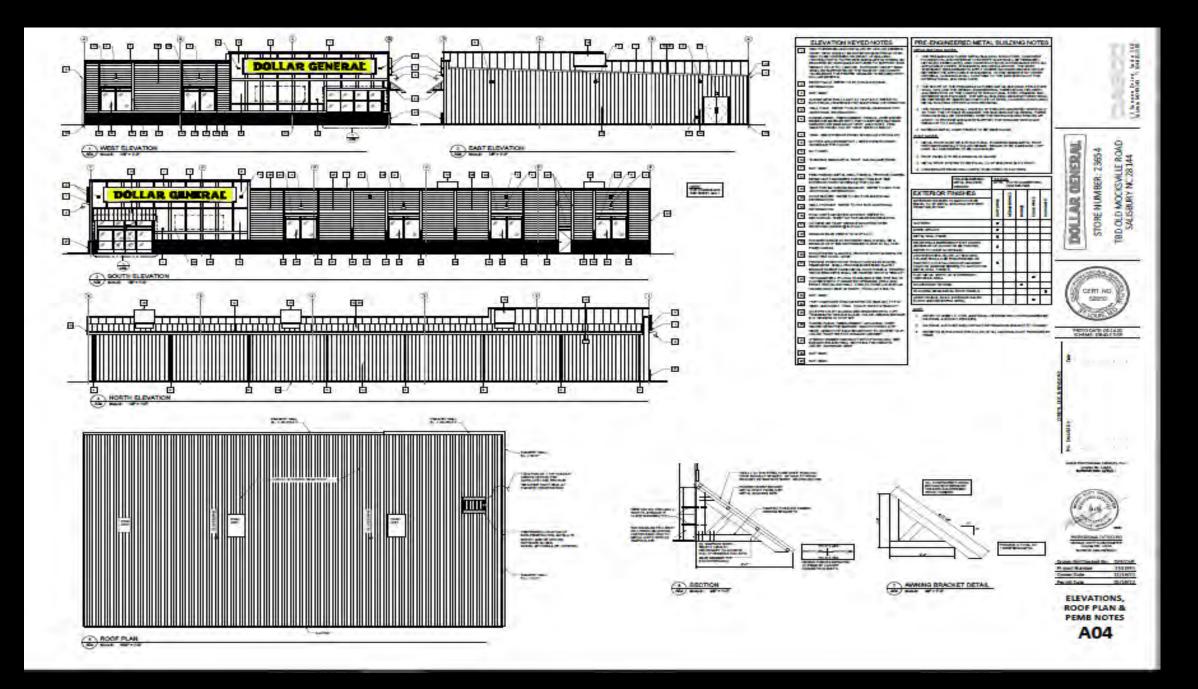
The second second

PO BOR 6480 THOMASHUE, GA 21750



THE REPORT OF TH





the second s	TI	T2	T3		T4				T6		Assigned	Assigned Districts		Planned I		ment
BASE DISTRICT	OSP	RR	GR	UR	HR	RMX	NMX	CMX	DMX	HB	LI	HI	HS	CI	MHD	TND
Residential									-							
Dwelling-Single Family	P	P	- p	- P-	p	p	P	P	P-	-	-			P.	h	p-
Dwelling-Multifamily 4 units/bldg. or less	-		PND	P	PS	Р	P	P	P	Р	-	-	P	-	Р	р
Dwelling-Multifamily more than 4 units/bldg.		-	-	*	-	P	P	P	Ð	Р	-		P	-	-	р
Dwelling-Secondary	-	SUP/CD	SUP/CD	SUP/CD	SUP/CD	SUP/CD	P	P	р	-	-	-	P	-	-	P P
Family Care Home (6 or less residents)		P	р	p.	p	p	Р	р	Р	P	-		P	P		p
Home Occupation	PS-	PS	PS	PS	PS	PS	-	-		-		-	PS	PS	PS .	PS
Housing Service for the Elderly	-		PS	PS	-	Р	P	P	p	P	-	-	P	P	-	P P
Live-Work Unit	-	-	-		-	PS	PS	PS	PS	-	_	-	PS	-	-	PS
Manufactured Housing		PS	-	-		-	-					-			PS	-
Lodging												-				
Bed and Breakfast	-	P	Р	P	Р	р	Р	р	P	Р	-	-	P.	-	-	Р
Hotel/Motel/Inn		-			-	-	-	P	P	Р	-	-	- Pi	-	-	р
Rooming or Boarding House	-	-	-	-	-			_		1.00	-	-	Р	-	-	p
Office / Service			_				-					_				
Animal Services		PS	-	PS	-		P P	P.	P	Р	p	- P	- b	-	-	P P
Banks, Credit Unions, Financial Services	-	-	-	-	-	P.	Р	P	P	Р	-	-	P	-	ł	р
Business Support Services		1000	-			p	- P	P	P.	P	p	- P - 1	p .			p
Child Care Home	PS	PS	PS	PS	18	PS	PS	P5	PS	PS .	-	-	PS	PS	18	PS
Child Care Center in Residence	SUP/CD	SUP/CD	SUP/CD	SUP/CD	SUP/CD	PS	PS	PS	PS	PS	-		PS	PS	PS	PS
Commercial Child Care Center		-		-		SLP/CD	PS	PS	PS PS	PS	-		PS	PS		PS
Community Service Organization	-	-	-	-		p	P	P	P	Р	-		P	P		p
Drive Thru Service	-				-	PS	PS	P	SUP/CD	P	-	-	-	-	-	SUP/CI
Equipment Rental						—	-	P	PS	p	р	P.				—
Funeral Home		$\sim - \sim$				r	p .	P	р	P	-		Р			p
Group Care Facility (More than 6 residents)		-		SUP/CD		PS	PS	PS	PS	PS	-		PS	PS		PS
Government Services	SUP/CD	SUP/CD	SUP/CD	SUP/CD	SUP/CD	SUP/CD	SUP/CD	SUP/CD	SUP/CD	SUP/CD	SUP/CD	SUP/CD	SUP/CD	SUP/CD	SUP/CD	SUP/C
Laundry Services	-			_		12 I	- P - 1	P	- P	P		-				p
Medical Clinic			1	_	-	Р	D	D	P	P.	-		P	SUP/CD	-	Р

2	TI	T2	T3		T 4				T6		Assigned I	Districts	Planned Development				
BASE DISTRICT	OSP	RR	GR	UR	HR	RMX	NMX	CMX	DMX	HB	LI	HI	HS	CI	MHD	TND	
Office / Service (cont.)																	
Outdoor Kennels	le se este	P			-	-	-	P	-	P	-				-	-	
Post Office	-		-		-	Р	P	р	P	p.	P		Р	Р		p	
Professional Services	-	-	-	PND	-	Р	P	Р	P	P	P.	P	P		-	Р	
Residential Treatment Facility	-	SUP/CD	-	-	-	SUP/CD	SUP/CD	P		P	-	-		-	-	SUP/CD	
Studio: Art, dance, martial arts, music	-	-		-	-	р	р	Р	р	p	-	-	р	SUP/CD	-	Р	
Vehicle Services: Minor Maintenance/Repair	-	_			-	-	р	P	Р	P.	Р	P	-	-	-	-	
Vehicle Services: Major Repair/Body Work		-				-	-	SUP/CD	PS	PS	Р	Р	-	-		-	
Retail / Restaurant			_											_			
Alcoholic Beverage Sales Store	-				-		SUP/CD	P	Р	Р	أسترجه والأرا		SUP/CD		_	Р	
Auto Parts Sales	-	-			-	-	Р	Р	- P	p	_			100 - Carlos (100 - Carlos (10			
Bar/Tavem/Night Club	_	-	-	-	-		SUP/CD	SUP/CD	SUP/CD	SUP/CD	-	_	-		-	p	
Drive-Thru Retail/Restaurant			-	-	-	-	-	P	Р	P	-	-	-	-	-	Р	
Gas Station	-			1	-	100 million (1997)	PS	PS	PS	p	P					PS	
General Retail: 3,500 sf or less		-		-		SUP/CD	PS	Р	р	p.	-	-	P	-		p	
General Retail: 3,501 sE = 10,000 sF	-	-	-	-	-	SUP/CD	SUP/CD	р	P	<u>ę.</u>	-	-	P	-	-	P	
General Retail: 10,001 sf = 50,000 sf		-	-	-	-	-	-	р	p	р	-		SUP/CD	-	-	p	
General Retail: Greater than 50,000 sf	-	-	-	-		-		SUP/CD	SUP/CD	SUP/CD	-	-	-	-	- 1	SUP/CD	
Restaurant	-	-	-	-	-	SUP/CD	P	P	Р	P	-		P		-	Р	
Vehicle or Heavy Equipment Sales		-	-	-		-	——	P	PS	p	Р	P		-	-	PS	
Entertainment / Recreation	n						-			-							
Adult Establishment	-	-	-	-	-	-				PS	-		100-000	-		-	
Amusements, Indoor	-	_	-			-	_	P	P	р	P	P	P		-	-	
Amusements, Outdoor		_		-		-		P	P	p	- P	P	_				
Cultural or Community Facility	-	P	-	-		P	P	P	Р	P	P	Р	P	P	P	Р	
Internet/Electronic Gaming	1 <u> </u>		1944 - 1944 - 1944 - 1944 - 1944 - 1944 - 1944 - 1944 - 1944 - 1944 - 1944 - 1944 - 1944 - 1944 - 1944 - 1944 -	and the second	-		1	-	-	PS		1.00			-	-	
Meeting Facility		P			-	P.	p-	P	р	p	P	P	р	Р	P	p	
Recreation Facilities, Indoor	1	P	1.3-2	-	100-00	P'	P	P	Р	P	P	P	Р	Р	-	-	
Recreation Facilities, Outdoor	P	P	P	P	P	P	P	P	T	p	Р	P	P	SUP/CD	P	P	
Theater, Movie	- 1				_			р	P	p				Р	-	-	
Theater, Live Performance	-	-	-	-	-	-	P	P	P	р	-	-	Р	P	-	p	

	TI	T2	T3		T 4		1	5	T6		Assigned	Districts		Plan	ned Develop	oment
BASE DISTRICT	OSP	RR	GR	UR	HR	RMX	NMX	CMX	DMX	HB	LI	HI	HS	CI	MHD	TND
Manufacturing / Wholesale	e / Storag	e					· · · · · · ·									
Agriculture	P	P	(Inc				-	-		-			-			-
Laundry, dry cleaning plant										P	Р	P	P		-	-
Manufacturing, Light	_	The n	otition	er will			-	P	Р	P	P	р	_			-
Manufacturing, Neighborhood	-	ine p	etition			PS	Р	P	Р	Р	P	р	-	-	-	P
Manufacturing, Heavy		nronc	ise a co	onditio	n				-			- P	-	_		-
Media production						-	-	P	P	P	P	P	Р			-
Metal products fabrication,	-	to res	trict us	ses to t	he			p		p	р	1				
machine or welding shop	_						_	P	P	15	P	P				-
Mini-Warehouse	_	currei	nt prop	posal				P	-	P	P	P	_			
Research and development	-					-	-	SUP/CD	SUP/CD	Р	Р	p	P	-	-	P
Storage: Outdoor Storage Yard		only;	no oth	er CM>	<						P	P				
as a primary use						-	_				P	P		-		-
Storage: Warehouse/Indoor		uses t	to be a	llowed	•		1000	PS	PS	p	p	p				
Storage						_	_	15	1.9		- P			-		_
Wholesaling and distribution	-	-		-		-	-			Р	Р	P	-			-
Civic / Institutional											-	-				
Campground	PS	PS	_			-			-						-	
Cemetery	P	PS	-	-	-	PS	PS	P	P	P	P	P	P	-	P	P
College/University	_	-	-			SUP/CD	SUP/CD	SUP/CD	SUP/CD		-	-	-	P		-
Hospital						SUP/CD	SUP/CD	SUP/CD	SUP/CD	-		-	р	P		-
Public Safety Station	-	SUP/CD	SUP/CD	SUP/CD	SUP/CD	PS	PS	P	Р	P.	P	P	Р	SUP/CD	- P	Р
Religious Institution		P	- P	P	P	p	P	- P	P	P	P P	P	p	P.	P	P P
School: Elem. & Secondary	-	P	p	P	P	p	P	P	P					.P		P.
School: Vocational/Technical	-	-				P	Р	P	P	Р	P	P	P	P	P	Р
Transportation / Infrastruc	ture		_				-				_					
Air Transportation		SUP/CD	-						-		- P	P				-
Parking Lot (primary use)			-	-		- P	Р	P	P	P	P	Р	P P	-	-	-
Parking Structure (primary use)		-	-		-	SUP/CD	SUP/CD	SUP/CD	SUP/CD	SUP/CD	SUP/CD	SUP/CD	SUP/CD	-		SUP/CI
Road/Rail Transit - Passenger		- 1	-	-	-	P	P	P	P	P	Р	P	Р		P	Р
Road/Rail										р	P	P			1	
Freight/Courier/Trucking	-															
Utilities-Class 1	P	p	P	p.	Р	р	- P	— P —	- P	P	p.	P	P	- P	P	P
Utilities-Class 2	SUP/CD	SUP/CD	SUP/CD	SUP/CD	SUP/CD	SUP/CD	P	P	P	P.	- P	P	p	P	p	SUP/CD
Utilities-Class 3	-	SUP/CD	-			11		SUP/CD		SUP/CD	P	P	-	-	-	-
Wireless Telecomm Facility: Stealth	- 1		PS	PS	PS	PS.	PS	PS	PS	PS	PS	PS	PS	PS.	PS	PS
Wireless Telecomm Facility: Tower	-	-	-	-	-	-		SUP/CD	SUP/CD	SUP/CD	PS	PS	SUP/CD	SUP/CD		-

Vision 2020 Policies

• Vision Statement/Policy:

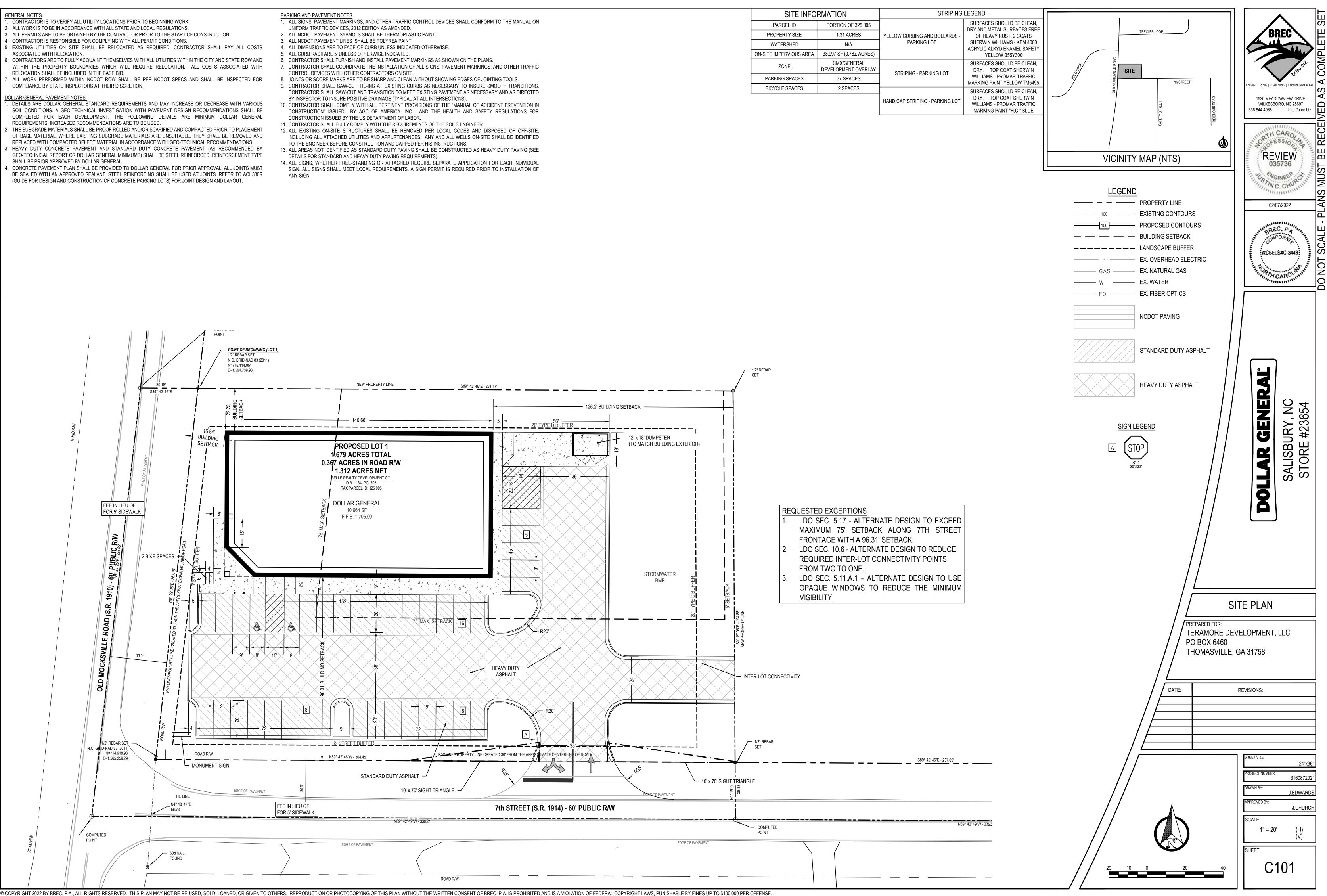
POLICY N-7: Appropriately located, designed and scaled stores and services providing basic necessities to residents of the city's older neighborhoods shall be encouraged.

POLICY C-26: Neighborhood serving businesses shall be designed at a residential scale and character.

- ALL WORK IS TO BE IN ACCORDANCE WITH ALL STATE AND LOCAL REGULATIONS.
- EXISTING UTILITIES ON SITE SHALL BE RELOCATED AS REQUIRED. CONTRACTOR SHALL PAY ALL COSTS ASSOCIATED WITH RELOCATION.
- COMPLIANCE BY STATE INSPECTORS AT THEIR DISCRETION.

- REQUIREMENTS. INCREASED RECOMMENDATIONS ARE TO BE USED.
- THE SUBGRADE MATERIALS SHALL BE PROOF ROLLED AND/OR SCARIFIED AND COMPACTED PRIOR TO PLACEMENT
- SHALL BE PRIOR APPROVED BY DOLLAR GENERAL.
- (GUIDE FOR DESIGN AND CONSTRUCTION OF CONCRETE PARKING LOTS) FOR JOINT DESIGN AND LAYOUT.

- 5. ALL CURB RADII ARE 5' UNLESS OTHERWISE INDICATED.
- CONTROL DEVICES WITH OTHER CONTRACTORS ON SITE.



CES SHALL CONFORM TO THE MANUAL ON	SITE INFORMATION		
	PARCEL ID	PORTION OF 325 005	
	PROPERTY SIZE	1.31 ACRES	YELLOW CURBING AN
E.	WATERSHED	N/A	PARKING L
	ON-SITE IMPERVIOUS AREA	33,997 SF (0.78± ACRES)	
HOWN ON THE PLANS. AVEMENT MARKINGS, AND OTHER TRAFFIC	ZONE	CMX/GENERAL DEVELOPMENT OVERLAY	STRIPING - PARI
WING EDGES OF JOINTING TOOLS.	PARKING SPACES	37 SPACES	
SSARY TO INSURE SMOOTH TRANSITIONS. /EMENT AS NECESSARY AND AS DIRECTED ECTIONS). IE "MANUAL OF ACCIDENT PREVENTION IN IEALTH AND SAFETY REGULATIONS FOR	BICYCLE SPACES	2 SPACES	HANDICAP STRIPING

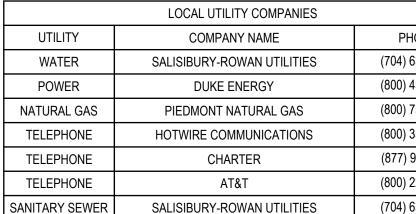
GENERAL NOTES

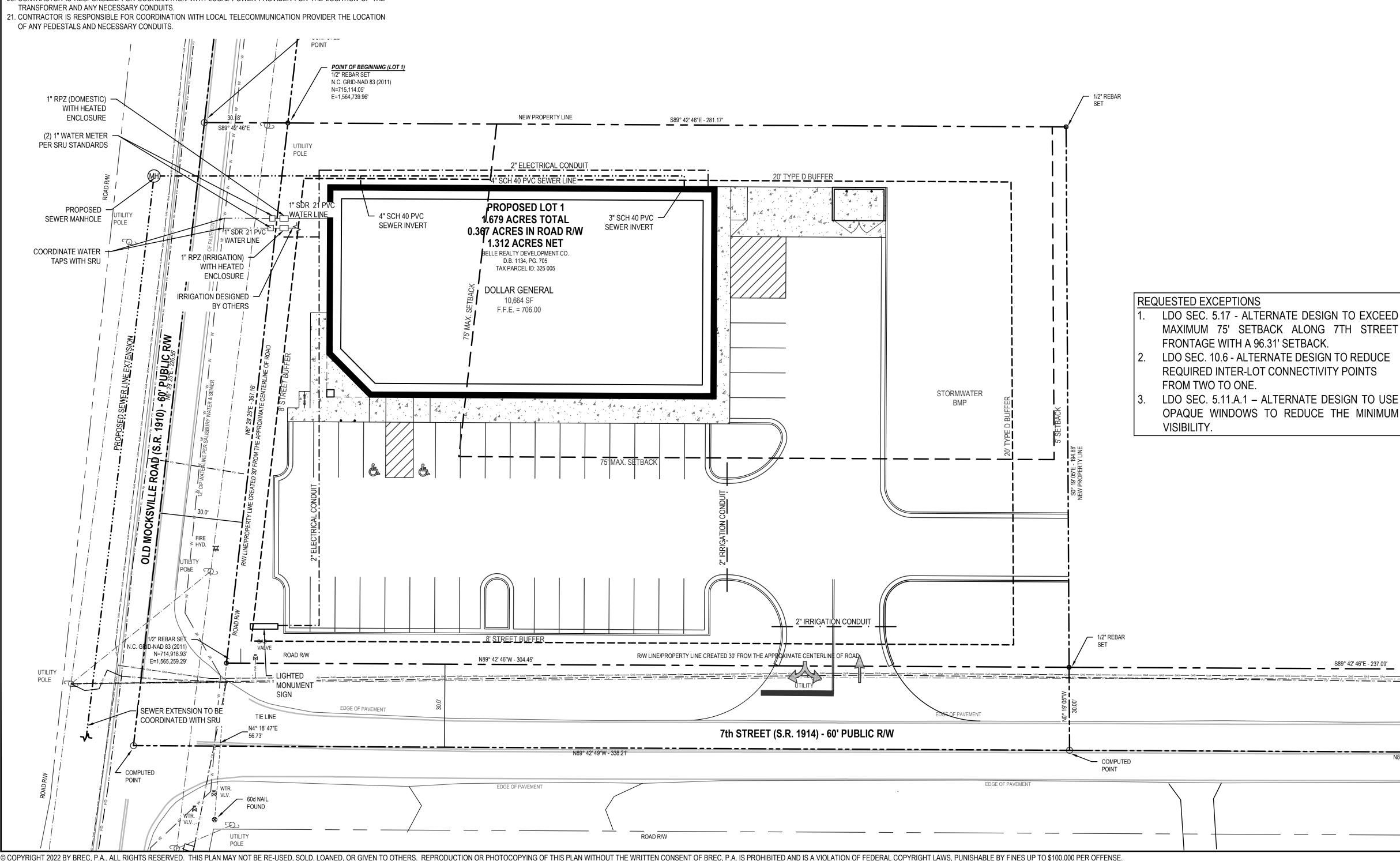
CONTRACTOR IS TO VERIFY ALL UTILITY LOCATIONS PRIOR TO BEGINNING WORK.

- ALL WORK IS TO BE IN ACCORDANCE WITH ALL STATE AND LOCAL REGULATIONS.
- ALL PERMITS ARE TO BE OBTAINED BY THE CONTRACTOR PRIOR TO THE START OF CONSTRUCTION.
- CONTRACTOR IS RESPONSIBLE FOR COMPLYING WITH ALL PERMIT CONDITIONS. EXISTING UTILITIES ON SITE SHALL BE RELOCATED AS REQUIRED. CONTRACTOR SHALL PAY ALL COSTS ASSOCIATED WITH RELOCATION.
- CONTRACTORS ARE TO FULLY ACQUAINT THEMSELVES WITH ALL UTILITIES WITHIN THE CITY AND STATE ROW AND WITHIN THE PROPERTY BOUNDARIES WHICH WILL REQUIRE RELOCATION. ALL COSTS ASSOCIATED WITH RELOCATION SHALL BE INCLUDED IN THE BASE BID.
- ALL WORK PERFORMED WITHIN NCDOT ROW SHALL BE PER NCDOT SPECS AND SHALL BE INSPECTED FOR COMPLIANCE BY STATE INSPECTORS AT THEIR DISCRETION.

ON-SITE UTILITY NOTES

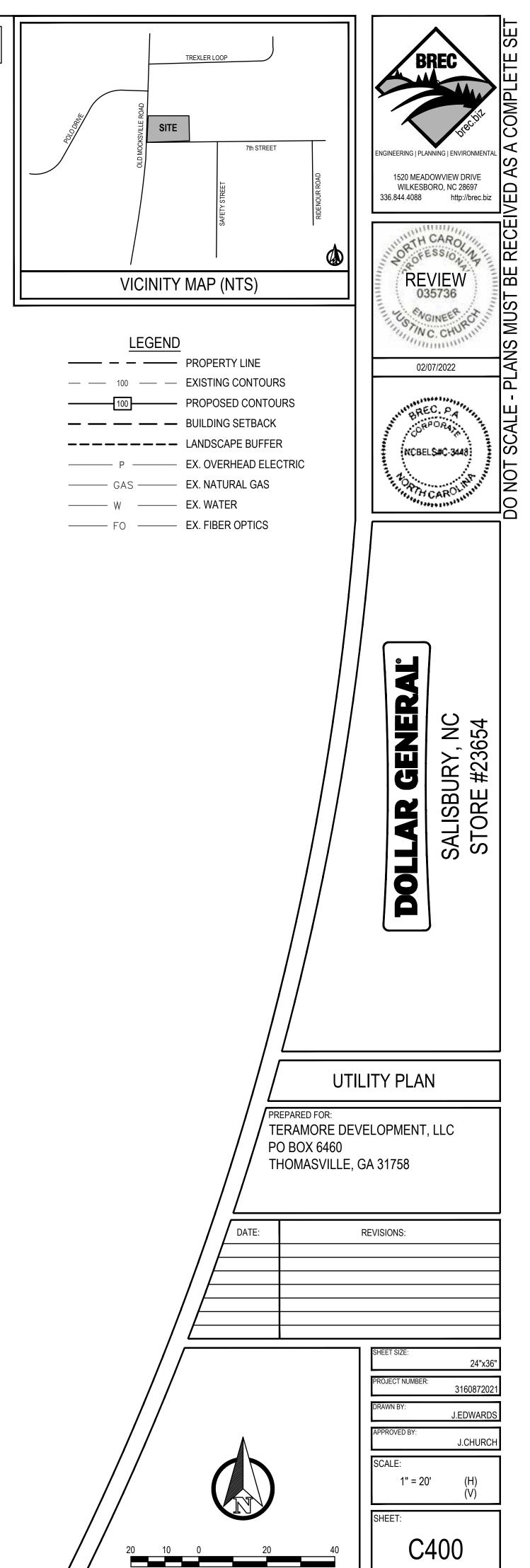
- FOR GENERAL SITE WORK, SEE SHEET C100.
- ALL WATER DISTRIBUTION PIPE SHALL BE DUCTILE IRON WATER PIPE CONFORMING TO ALL STATE AND LOCAL STANDARDS.
- ALL DUCTILE IRON PIPE SHALL BE PRESSURE CLASS 50 OR GREATER. ALL SANITARY SEWER PIPE SHALL BE SDR 35 PVC PIPE FOR GRAVITY FLOW AND SCH 40 FOR PRESSURED FLOW
- (BEDDED IN STONE) CONFORMING TO ALL STATE AND LOCAL STANDARDS. FITTINGS 4" AND LARGER SHALL BE DUCTILE IRON (PUSH-ON TYPE JOINT) CONFORMING TO ANSI AND AWWA STANDARD SPECIFICATIONS.
- PIPE AND FITTINGS 3" AND SMALLER ARE TO BE EITHER PVC SCHEDULE 40 WITH SOLVENT WELD JOINTS OR SOFT K-COPPER. GATE VALVES SHALL BE TELESCOPE TYPES. ALL VALVES MUST BE MUELLER, M&H OR KENNEDY AND BE RATED 175 PSI WORKING PRESSURE AND 300 PSI HYDROSTATIC TEST PRESSURE. ALL VALVES WILL BE OPEN LEFT AND BE CAST OR DUCTILE IRON BODIED.
- ALL WATER MAINS SHALL HAVE A MINIMUM COVER OF 3' ABOVE THE TOP OF THE PIPE.
- THE MINIMUM HORIZONTAL SEPARATION BETWEEN THE CLOSEST TWO POINTS OF THE WATER AND SEWER LINE IS TEN FEET (10'). THE MINIMUM VERTICAL SEPARATION BETWEEN THE CLOSEST TWO POINTS OF THE WATER AND SEWER LINE IS EIGHTEEN INCHES (18").
- THRUST BLOCKS SHALL BE PROVIDED AT ALL BENDS.
- 0. DIMENSIONS SHOWN ARE CENTERLINE OF PIPE OR FITTINGS.
- 1. ALL SPRINKLER, DOMESTIC, AND SANITARY LEADS TO THE BUILDING SHALL END 5' FROM THE EDGE OF BUILDING AS SHOWN ON PLAN AND SHALL BE PROVIDED WITH A TEMPORARY PLUG AT END (FOR OTHERS TO REMOVE AND EXTEND AS NECESSARY).
- 12. ALL WATER MAINS SHALL BE HYDROSTATICALLY TESTED AND DISINFECTED BEFORE ACCEPTANCE. SEE SITE WORK SPECIFICATIONS.
- 13. ALL GATE VALVES/BOXES SHALL BE TO TOWN/CITY STANDARDS.
- 14. ALL TRENCHING, PIPE LAYING, AND BACKFILLING SHALL BE IN ACCORDANCE WITH FEDERAL OSHA REGULATIONS.
- 15. SEE SITE SPECIFICATIONS FOR BACKFILLING AND COMPACTION REQUIREMENTS. 16. SITE CONTRACTOR SHALL HAVE APPROVAL OF ALL GOVERNING AGENCIES HAVING JURISDICTION OVER THIS
- SYSTEM PRIOR TO COMPLETION. 7. INSTALLATION OF THIS PLAN SHALL BE DONE IN STRICT ACCORDANCE WITH SITE WORK SPECIFICATIONS.
- 18. SEE ELECTRICAL PLAN FOR SITE LIGHTING LAYOUT.
- 19. SEE 'M' SHEETS FOR CONTINUATION OF FACILITIES INTO AND OUT OF THE BUILDING.
- 20. CONTRACTOR IS RESPONSIBLE FOR COORDINATION WITH LOCAL POWER PROVIDER FOR THE LOCATION OF THE
- 21. CONTRACTOR IS RESPONSIBLE FOR COORDINATION WITH LOCAL TELECOMMUNICATION PROVIDER THE LOCATION



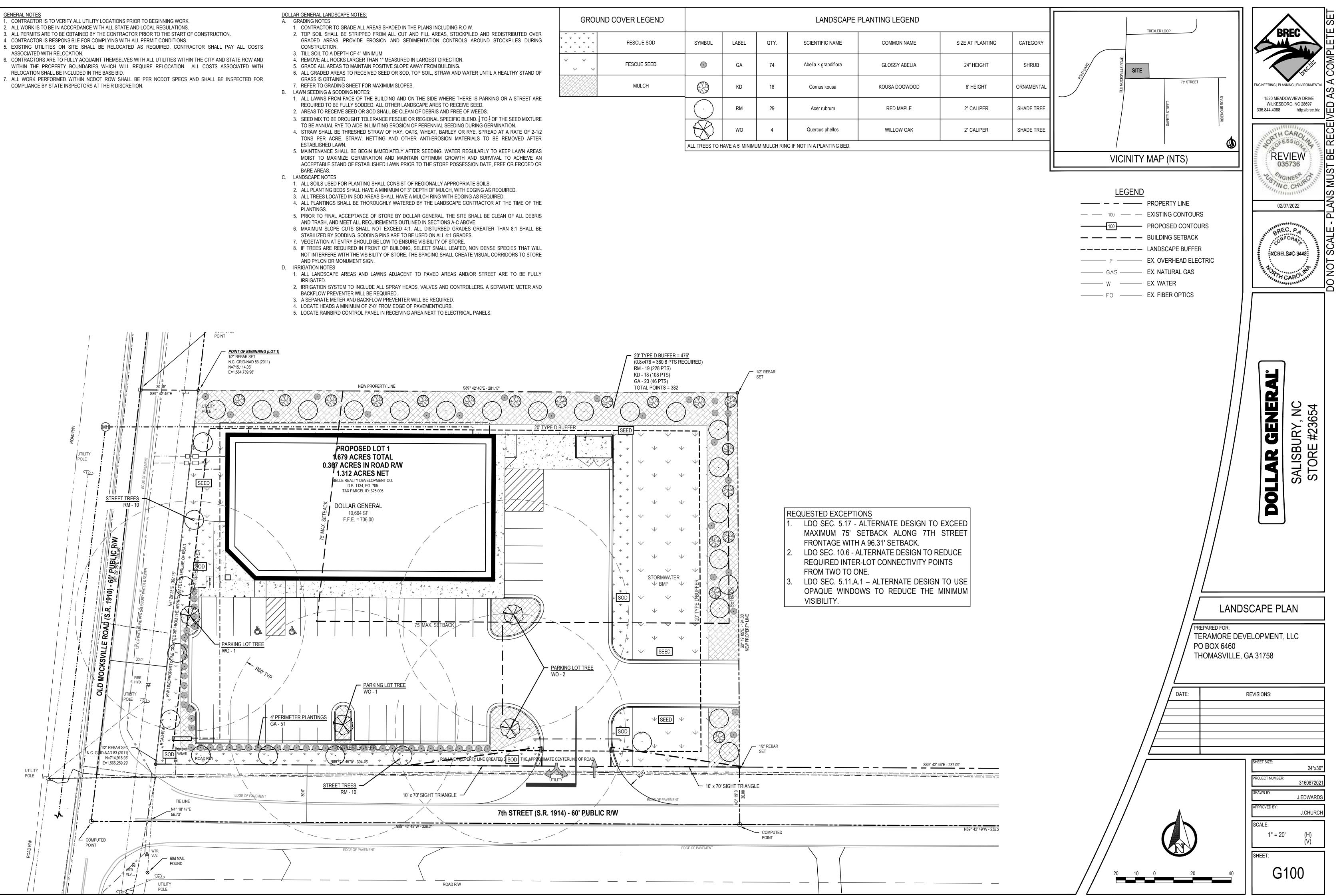


PHONE (704) 638-5300 (800) 452-2777 (800) 752-7504 (800) 355-5668 (877) 906-9121 (800) 225-5288 (704) 638-5300





S89° 42' 46"E - 237.09



[©] COPYRIGHT 2022 BY BREC, P.A., ALL RIGHTS RESERVED. THIS PLAN MAY NOT BE RE-USED, SOLD, LOANED, OR GIVEN TO OTHERS. REPRODUCTION OR PHOTOCOPYING OF THIS PLAN WITHOUT THE WRITTEN CONSENT OF BREC, P.A. IS PROHIBITED AND IS A VIOLATION OF FEDERAL COPYRIGHT LAWS, PUNISHABLE BY FINES UP TO \$100,000 PER OFFENSE

IG R.O.W.	GROUNE	OCOVER LEGEND				LANDSCAPE	PLANTING LEGEND
TOCKPILED AND REDISTRIBUTED OVER TROLS AROUND STOCKPILES DURING	V V V V V V V V V V V V V V V V	FESCUE SOD	SYMBOL	LABEL	QTY.	SCIENTIFIC NAME	COMMON NAME
FION. NG. AND WATER UNTIL A HEALTHY STAND OF	Ψ Ψ Ψ Ψ	FESCUE SEED	\odot	GA	74	Abelia × grandiflora	GLOSSY ABELIA
		MULCH		KD	18	Cornus kousa	KOUSA DOGWOOD
E THERE IS PARKING OR A STREET ARE ECEIVE SEED. REE OF WEEDS. FIC BLEND. $\frac{1}{4}$ TO $\frac{1}{2}$ OF THE SEED MIXTURE			\bigcirc	RM	29	Acer rubrum	RED MAPLE
DING DURING GERMINATION. Y OR RYE. SPREAD AT A RATE OF 2-1/2 MATERIALS TO BE REMOVED AFTER			$\langle \rangle$	WO	4	Quercus phellos	WILLOW OAK

- Continue Special Events
- Continue to Purchase and Revolve Properties.
- Lee Street Charette Implementation
- Assist with Coordination of Groups/Plans for Confederate Prison
- Continue Funding Downtown Salisbury Inc. (DSI) at current level.
- Fund those projects described in the Level of Service (LOS) projections submitted by the City Urban Planner and the Community Appearance Commission
- Continue Staff Assistance with Special Projects in the Downtown.

The 2002 2003 members of Downtown Salisbury Incorporated were: Steve Fisher, President; Foster Owen, Vice President; Denny Mecham, Secretary; Brian Miller, Treasurer: Mike Fuller, Past President; Rev. Murray Edward, Dr. Catrelia Hunter, Joe Morris, Gray Stout, Janie Allen, Gus Andrews, Bill Burgin, Jane Wise Crosby, Gerald Dillard, Jeff Gniadek, Kate Morgan, Ed Norvell and Bruce Wilson.

Mayor Kluttz thanked Mr. Fisher and added that she telt that what had happened downtown has been wonderful and she and Council are very supportive of their efforts.

Mayor Khatiz then thanked all of the presenters, Mr. Perry Hood, Dr. John Wear, Jr., Mr. Steve Fisher, and all the members of their respective boards.

ZONING MAP AMENDMENT Z-22-02 - RODNEY QUEEN (WOODSTONE)

Z-22-02 - Rodney Queen (Woodstone)

Old Mocksville Road and 7ⁿ Street Extension

The request is to rezone approximately 5.65 acres located at the northeast corner of Old Mocksville Road and 7th Street Extension from R-8 Single Family-8 Residential to 8-RT Retail Trade Business.

(a) Mr. Harold Poole, Senior Planner, informed Council that Rodney Queen (for a project known as Woodstone) has requested a change in zoning for property located at the corner of Old Mocksville Road and 7° Street Extension from R-8 to B-RT. He informed Council that the Planning Board has unanimously approved the request with the addition of a GDA (General Development-A) overlay. Mr. Poole noted that there had been three (3) previous attempts to rezone the property, in 1986, 1987, and 1989, by an out of-state company and all three

received staff support. However, there was substantial neighborhood opposition and the requests were denied.

Mr. Poole explained that there had been a concern raised about the traffic capacity on Old Mocksville Road. He pointed out that Old Mocksville Road did not appear to be near capacity. He also said that the Planning Board has approved the request by a vote of 10-0, with Rodney Queen (a planning board member) abstaining.

(b) Mayor Kluttz then opened the public hearing for those who wished to speak in favor of the zoning map amendment to come forward. Those speaking in favor of the zoning map amendment were:

Mr. Warren Rice, 102 Polo Drive, expressed his concern that in order to buy anything he has to drive three (3) miles or more. He added that Mocksville Road was lightly traveled.

Mr. Rodney Queen, Polo Drive, told Council that he was the developer seeking to develop the property. He stated that the property was currently zoned R-8 and it was evident that the property was not residential. He added that he felt it was appropriate to develop something for the neighborhoods in that area. Mr. Queen said that the property would be developed with projects that would be conducive with the community.

Mr. Mark Lewis, 136 Rugby Road, told Council that he felt the best and highest use for the property was retail/commercial. He noted that homeowners in the area have to drive over two (2) miles to reach basic services. Mr. Lewis noted that Planning Staff had recommended the rezoning of the property to retail/commercial in 1986, 1987, and 1989. He added that he had one concern about the adjacent properties and maintenance of proper buffers. Mr. Lewis said that adding a General Overlay-A, which would require site plan approval before anything could be constructed, would satisfy his concerns. He reiterated that the zoning amendment should be approved because it meets the vision set forth in the 2020 policy, is recommended by staff and by a unanimous vote of the Planning Board.

Mayor Kluttz then called for those who wished to speak in opposition to the rezoning amendment. Those who spoke in opposition were:

Ms. Jane Steinberg, Eagle Heights, expressed her concern that Dr. John Blount requested a rezoning request for property located down the road from the property in question and he was denied. She added that she realized the properties might not be in the same situations but Council should be fair to everyone.

Since no one else was present to speak for or against the above proposal, Mayor Kluttz closed the public hearing.

Councilman Martin pointed out that the Planning Board had a unanimous vote on the request and he felt it would be a win-win deal with the overlay and that this is not anything that is detrimental to the neighborhoods.

- -.

Mayor Pro Tem Woodson stated he had ridden by the property and it seemed to be a good place to put retail. He added that with the overlay he felt they could protect the neighbors.

Councilman Kennody stated he was in agreement with Councilmen Martin and Woodson.

Councilman Burgin agreed stating that the property is located adjacent to property zoned BCS and is located at an intersection. He noted that this situation is very different from that of Dr. Blount. Mr. Burgin suggested that if B-RT allows for any kind of B-1 type function, then perhaps Dr. Blount could work something out with Mr. Queen to locate in this area. Councilman Burgin said that the property was in a well-populated area, one with expendable income that could support this type of zoning, and he felt it was a good idea.

(c) Thereupon Councilman Burgin made a motion to adopt rezoning from R-8 to B-RT with GD A overlay. Councilman Kennedy seconded the motion. Messrs. Burgin, Kennedy, Martin, Woodson, and Ms. Kluttz voted AYE. (5-0)

AN ORDINANCE AMENDING THE OFFICIAL ZONING MAP OF THE CITY OF SALISBURY, NORTH CAROLINA, BY REZONING APPROXIMATELY 5.65 ACRES AT THE NORTHEAST CORNER OF THE INTERSECTION OF OLD MOCKSVILLE ROAD AND SEVENTH STREET EXTENSION, IDENTIFIED AS PARCEL 5 ON FRANKLIN TOWNSHIP TAX MAP 325, FROM R-8 SINGLE-FAMILY-8 RESIDENTIAL DISTRICT TO B-RT RETAIL TRADE BUSINESS DISTRICT WITH A GD-A GENERAL DEVELOPMENT-A OVERLAY.

(The above ordinance is recorded in full in Ordinance Book No. 19, order Chapter X1 – Zoning & Planning, at Page No.11, and is known as Ordinance No. 2003 12.)

ALLEY CLOSING - 1400 BLOCK OF SOUTH BOUNDARY STREET

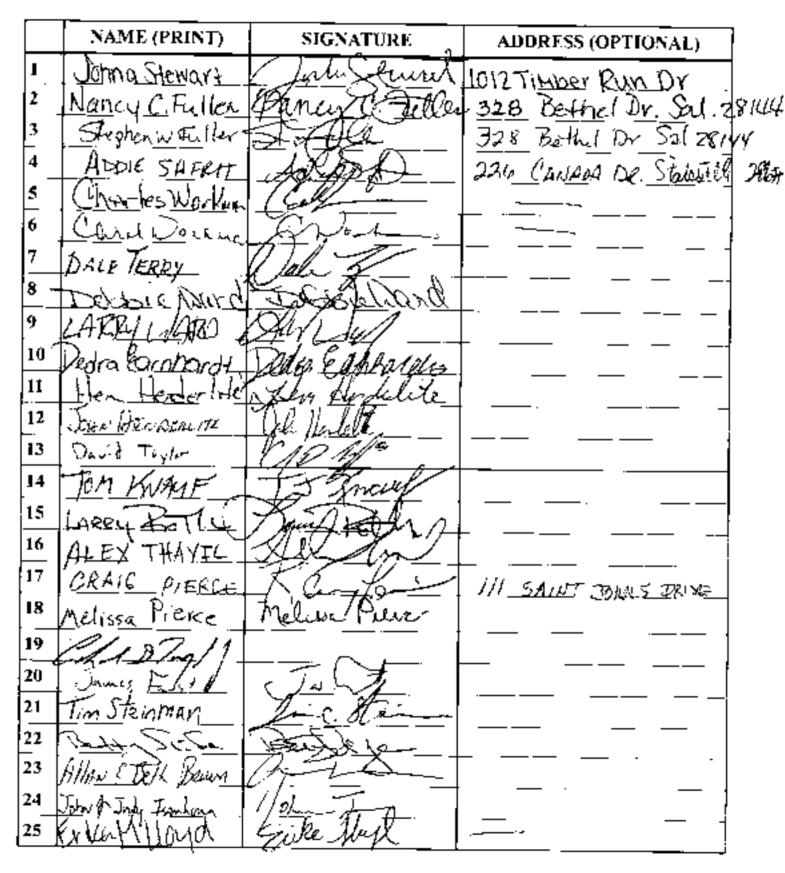
(a) Ms. Wendy Brindle. Traffic Engineer, stated that on January 7, 2003, Council adopted a resolution of intent to close an alley in the 1400 Block of South Boundary Street, which runs behind the Community Baptist Church. She stated that staff had made all necessary notifications to the public as required by General Statutes. Ms. Brindle said that G.S. 160A-299 regulated the closing of the streets or alleys and it states "no individual shall be deprived of reasonable means of ingress and egress to bis property" and she added that these conditions would be met. DATE: 2/15/2022

THIS PETITION IS TO REQUEST THE SALISBURY PLANNING BOARD STOP COMMERCIAL PLOT ZONING IN OUR NEIGHBORHOOD COMMUNITY OF OLD MOCKSVILLE ROAD AND 7TH STREET EXTENTISION

ADDRESS (OPTIONAL) NAME (PRINT) SIGNATURE 20FER SRELER 28144 L 113 Aaron Way 28144 2 Mallory Braun Masso Row 3 28\44 amila Palerno 4 108 Dandridge Pl Emily Hounshe Katokoli 28144 5 108 Danskige P/ 28144 Nichael Hourshel 310 Stral Ellis St. 28444 6 Coner. lant legaint 309 112 Ban 6 St 28144 ē (* 17. 8 $Q\mathcal{D}$ 7 Welliston Dr. Susan Hall 9 Sugart sstiat 10 -+ 11 (Slona Laworse Causine 12 alerno aler Mo 13 14 15 28146 16 28144 Or. 17 JW7. 18 28144 15 Wellington D-19 20 21 ТC. <u>~ с</u> 1 22 23 South 2805 Byron Sulshurg Joan 24 Mart South 805 Byron Dr Salsburg 25

DATE: 2/15/2022

THIS PETITION IS TO REQUEST THE SALISBURY PLANNING BOARD STOP COMMERCIAL PLOT ZONING IN OUR NEIGHBORHOOD COMMUNITY OF OLD MOCKSVILLE ROAD AND 71B STREET EXTENTISION



DATE: 2/15/2022

ᢧ᠋᠋ᠴ᠋ ျာ THIS PETITION IS TO REQUEST THE SALISBURY PLANNING BOARD STOP COMMERCIAL PLOT ZONING IN OUR NEIGHBORHOOD COMMUNITY OF OLD MOCKSVILLE ROAD AND THESTREET EXTENTISION

	NAME (PRINT)	SIGNATURE	ADDRESS (OPTIONAL)
1	GARY KENN	Angtena	1202 SUMTER COURT
2	Parbara Soreh .	Bato Song	603 5. Fulton St
3	KETTH CONTHS _	feith fillin_	1625 HolsHouser RD
4_	<u>Syran Cettino</u>	Augan lolling.	1625 Holshauser ed
5	Mary, thats	May Munter	300-Forest Winds Dr
6			∔ ·- I
7		9 ·	·[
8		<u>↓</u> ·	4
9	└── ── ──	l	
10		·	
111_		.⊢	
12	4 – – – –	+	
13	 	·	
14	·	+	+
15	┨	+	
10	+		+
18	- <u>-</u>	+	+
┣ -			
19	+	+	-+
20	+	<u></u>	⊢
22		-+	
23	- - · · ·	┧	
24	- ···		
25	·		




At 500 signatures, this petition is more likely to be featured in recommendations!

=

•

Go to say persons approach



Movement: Stop Disruptive Building In Our Community.

Stop Commercial Zoning in Our Neighborhoods

461 have signed. Let's get to 500!

At 500 signatures, this petition is more likely to be featured in recommendations!

Joseph Sims started this petition to Selisbury NC Planning and Zoning Board

No more commercial zoning in neighborhoods.

In the North Side of Salisbury, NC past the Novant Hospital off of Old Mocksville Road there exist several neighborhoods. These neighborhoods are The Reserve, Woodfield, Hawkinstown, Country Club Hills, Eagle Heights, The Willows, Polo Commons a

Share this petition

Name Issues Silver	City	State	Postal Code Country	Signed On
Joseph Sims	Salisbury	NC	28144 US	2/12/2022
Brenda Goodman	Salisbury	NC	28144 US	2/12/2022
Diane Hooper	Salisbury	NC	28147 US	2/12/2022
Nancy Linn	Salisbury	NC	2 81 46 US	2/12/2022
Meagan Wilson	Salisbury	NC	2 814 6 US	2/12/2022
Sandra Roakes	Salisbury	NC	28146 US	2/12/2022
Jean Wurster	Seattle	WA	98144 US	2/12/2022
Elizabeth Brady	Salisbury	NC	2 81 44 US	2/12/2022
Mary Edens	Salisbury	NC	28144 US	2/12/2022
Dottie Abramowski	Boone	NC	28144 US	2/12/2022
Meredith Brincefield	Salisbury	NC	28146 US	2/12/2022
April Bryant	Kannapolis	NC	28081 US	2/12/2022
Elizabeth West	Salisbury	NC	28144 US	2/12/2022
Mary ann Roberson	Salisbury	NC	28147 US	2/12/2022
Sarah Mini	Salisbury	NC	28146 US	2/12/2022
Connie McCain	Salisbury	NC	28147 US	2/12/2022
Bill Hall	Salisbury	NC	28146 US	2/12/2022
Martha Loflin	Salisbury	NC	28147 US	2/12/2022
sam stanton	Charlotte	NC	28205 US	2/12/2022
Mackenzie Morphis	Salisbury	NC	28147 US	2/12/2022
Tanya Kluttz	Salisbury	NC	28147 US	2/12/2022
Georgia Kirchin	Salisbury	NC	28144 US	2/12/2022
Stephanie Husers	Salisbury	NC	28147 US	2/12/2022
Mandy Nance	Woodleaf	NC	27054 US	2/12/2022
Mary Summers	Salisbury	NC	28144 US	2/12/2022
Robin Rídenhour	Salisbury	NC	28147 US	2/12/2022
Margaret Young	Salisbury	NC	28144 US	2/12/2022
Jonathan Plummer	Salisbury	NC	28144 US	2/12/2022
Connie Duke	Salisbury	NC	28147 US	2/12/2022
Windy Humphrey	Salisbury	NC	28147 US	2/12/2022
Diane Fisher	Salisbury	NC	28144 US	2/12/2022
David Duke	Salisbury	NC	2814 7 U S	2/12/2022
Derek Pinkston	Salisbury	NC	28144 US	2/12/2022
Shakira Basinger	Salisbury	NC	28144 US	2/12/2022
Marlene Owen	Salisbury	NC	28147 US	2/12/2022
Liza Fisher	Charlotte	NC	28205 US	2/12/2022
Dawn Pinkston	Salisbury	NC	28146 US	2/12/2022
Darrell Pinkston	Salisbury	NC	28146 US	2/12/2022
Charlotte Scudder	Salvisa	KY	40372 US	2/12/2022
Ashley Honbarrier	Salisbury	NC	28144 US	2/12/2022
Melissa Heilig	Salisbury	NC	28144 U5	2/12/2022
Raquel Oden	Salisbury	NC	28144 US	2/12/2022
Anne Lyles	Salisbury	NC	28144 US	2/12/2022
drew Griffith	Salisbury	NC	28144 US	2/12/2022
Joyce Heath	Fowlerville	MI	48836 U5	2/13/2022
Leah Campion	Salisbury	NC	28147 US	2/13/2022
Jeanne Dangelo	Salisbury	NC	28144 US	2/13/2022
John Seybold	Salisbury	NC	28144 US	2/13/2022
Christine Gould	China Grove	NC	28023 US	2/13/2022
Matthew Sims	Sanford	NC	27330 US	2/13/2022
Seth Holtzman	Salisbury	NC	28144 US	2/13/2022
Brandi Fleeman	Salisbury	NC	28144 US	2/13/2022
Allison Walters	Salisbury	NC	28147 US	2/13/2022
	Series at 1		2017/03	2/ 13/2022

Heath Van Wagenberg	Salisbury	NC	28146 US	2/13/2022
A. Keppel	Littleton	CO	80130 US	2/13/2022
Meredith Sims	Henderson	NV	89052 US	2/13/2022
Deborah Messenger	Boone	NC	28607 US	2/13/2022
Jackie Wilson	Salisbury	NC	28146 US	2/13/2022
Cris Brincefield	Salisbury	NC	28146 US	2/13/2022
Kristine Blackwell	Salisbury	NC	28146 US	2/13/2022
Caroline Stephenson	Salisbury	NC	28144 US	2/13/2022
Michele Hillard	Salisbury	NC	28144 US	2/13/2022
Rosanne OMahony	Folcroft	PA	19032 US	2/13/2022
Joyce Ridenhour	Salisbury	NC	28144 US	2/13/2022
Mylinda Duncan	Salisbury	NC	28144 US	2/13/2022
Brittaney Hobbs	Mooresville	NC	28115 US	2/13/2022
Ashley Straight	Salisbury	NC	28147 US	2/13/2022
Ann Bostian	Salisbury	NC	28144 US	2/13/2022
David Kirkland	Salisbury	NC	28144 US	2/13/2022
Kristen Hodges	Salisbury	NC	28144 US	2/13/2022
Susan Link	Salisbury	NC	28144 US	2/13/2022
David Carmichael	Salisbury	NC	28144 US	2/13/2022
Karen Carmichael	Salisbury	NC	28144 US	2/13/2022
hannah cole	Salisbury	NC	28146 US	2/13/2022
Tom Fisher	Salisbury	NC	28144 US	2/13/2022
Kelly Austin	Salisbury	NC	28144 US	2/13/2022
Karen Holshouser	Salisbury	NC	28144 US	2/13/2022
brenda zimmerman	Salisbury	NC	28147 US	2/13/2022
Haley Sims	Salisbury	NC	28144 US	2/13/2022
Don Holshouser	Salisbury	NC	28144 US	2/13/2022
Heather Hopkins-Teeter	Salisbury	NC	28144 US	2/13/2022
Greg allen	Belmont	NC	28012 US	2/13/2022
Jennifer Sciortino	Salisbury	NC	28147 US	2/13/2022
Daphni Sciortino	Salisbury	NC	28144 US	2/13/2022
Jill Touchard	Sanford	NC	27330 US	2/13/2022
Sonya Rummage	Salisbury	NC	28144 US	2/13/2022
Toni Hooker	Salisbury	NC	28144 US	2/13/2022
Maria DMello	Salisbury	NC	28144 US	2/13/2022
Bullock Melissa	Salisbury	NC	28144 US	2/13/2022
Paul Curlett	Salisbury	NC	28147 US	2/13/2022
Pam Rutherford	Salisbury	NC	28147 US	2/13/2022
Carol Young	Salisbury	NC	28147 US	2/13/2022
Teresa Casmus	Salisbury	NC	28144 US	2/13/2022
Alexandria Kenny	Salisbury	NC	28144 US	2/13/2022
Traci Williams	Salisbury	NC	28144 US	2/13/2022
Wendy Harkey	Salisbury	NC	28144 UŞ	2/13/2022
Betsy Mowery	Greenville	SC	29607 US	2/13/2022
Sherry Sides	Spencer	NC	28159 US	2/13/2022
April Sherrill	Salisbury	NC	28146 US	2/13/2022
Lydia Hardy	Loris	SC	29569 US	2/13/2022
Nancy Nance	Salisbury	NC	28147 US	2/13/2022
Ben Fisher	Salisbury	NC	28144 US	2/13/2022
Chace Jensen	Salisbury	NC	28144 US	2/13/2022
Jeanette Lassiter	Salisbury	NC	28144 US	2/13/2022
Julie Kenny	Boone	NC	28607 US	2/13/2022
Katherine Sullivan	Salisbury	NC	28146 U5	2/13/2022
Sandra 5ullivan	Salisbury	NC	28147 US	2/13/2022

Sydney Sims	Boone	NC	28607 US	2/13/2022
Eva Nelson	Salisbury	NC	28144 US	2/13/2022
Elizabeth Poole	Salisbury	NC	28144 US	2/13/2022
Julie Pinkston	Charlotte	NC	28213 US	2/13/2022
Yasmín Harris	Salisbury	NC	28144 US	2/13/2022
Michael Morgan	Salisbury	NC	28144 US	2/13/2022
Nathan Jessup	Salisbury	NC	28144 US	2/13/2022
Karen Browning	SALISBURY	NC	28144 US	2/13/2022
Trudy Gale	Salisbury	NC	28144 US	2/13/2022
Karen Leonard	Salisbury	NC	28144 US	2/13/2022
Missie Alcorn	Salisbury	NC	28144 US	2/13/2022
Mark Van wagenberg	Salisbury	NC	28144 US	2/13/2022
Eric Knorr	Salisbury	NC	28144 US	2/13/2022
Delaine Fowler	Salisbury	NC	28144 US	2/13/2022
Ashley Currin	Salisbury	NC	28144 US	2/13/2022
Meredith Overcash	Salisbury	NC	28144 US	2/13/2022
Heather Brady	Salisbury	NC	28144 US	2/13/2022
Lesleigh Drye	Salisbury	NC	28144 US	2/13/2022
Claudia Swicegood	Salisbury	NC	28144 US	2/13/2022
Jessica Goodman	Salisbury	NC	28144 US	2/13/2022
Vaughn Nelson	Winston-Salem	NC	27111 US	2/13/2022
Linda Holshouser	Charlotte	NC	28202 US	2/13/2022
Nichole Towns	Salisbury	NC	28144 US	2/13/2022
Amy Wilson	Salisbury	NC	28144 US	2/13/2022
Erron Towns	Salisbury	NC	28144 US	2/13/2022
Raymond Alessandrini	Salisbury	NC	28146 US	2/13/2022
Julie Hlavacek	Salisbury	NC	28144 US	2/13/2022
Dennis Davidson	Salisbury	NC	28144 US	2/13/2022
Kimberly Smith	Salisbury	NC	28146 US	2/13/2022
Emily Graham	Salisbury	NC	28144 US	2/13/2022
Cara Reische	Salisbury	NC	28144 US	2/13/2022
Ann Palmer	Salisbury	NC	28144 US	2/13/2022
Lori Burke	Salisbury	NC	28144 US	2/13/2022
Diana Davidson	Salisbury	NC	28144 US	2/13/2022
Kim Petty	Salisbury	NC	28144 US	2/13/2022
Kathryn Setzer	Salisbury	NC	28144 US	2/13/2022
Kelly Goodman	Salisbury	NC	28144 US	2/13/2022
Gwin Barr	Salisbury	NC	28146 US	2/13/2022
Lynn Leonard	Salisbury	NC	28144 US	2/13/2022
Anthony Burton	Salisbury	NC	28147 US	2/13/2022
Mike Morris	Salisbury	NC	28144 US	2/13/2022
Sarah Busby	Salisbury	NC	28146 US	2/13/2022
Jennifer Flynn	Salisbury	NC	28146 US	2/13/2022
Prachee Jain	Salisbury	NC	28144 US	2/13/2022
Kelly Hammill	Salisbury	NC	28144 US	2/13/2022
Michele Knorr	Salisbury	NC	28144 US	2/13/2022
Kathryn Rusher	Salisbury	NC	28144 US	2/13/2022
John Messinger	Salisbury	NC	28144 US	2/13/2022
Wendy Fowler	Salisbury	NC	28144 US	2/13/2022
Sasha Rabon	Salisbury	NC	28144 US	2/13/2022
Robert Timberlake	Salisbury	NC	28144 US	2/13/2022
Lee Johnson	Salisbury	NC	28144 US	2/13/2022
Virginia Robertson	Salisbury	NC	28144 US	2/13/2022
Benjamin Ott	Salīsbury	NC	28144 US	2/13/2022
	•			

Julian Stevens	Salisbury	NC	28144 US	2/13/2022
Lee Brockmann	Salisbury	NC	28144 US	2/13/2022
Kimberly Stevens	Salisbury	NC	28144 US	2/13/2022
Betty Mickle	Salisbury	NC	28146 US	2/13/2022
Allison Adams	Salisbury	NC	28144 US	2/13/2022
Liz Messinger	Lillington	NC	27\$46 U\$	2/13/2022
Crystel Prugh	Salisbury	NC	28144 US	2/13/2022
Loraine Bearss	Salisbury	NC	28144 US	2/13/2022
Phyllis Steimel	Salisbury	NC	28144 US	2/13/2022
Marie Leonard-Hampton	Salisbury	NC	28146 US	2/13/2022
Ashlee Flippin	Salisbury	NC	28144 US	2/13/2022
Amanda Morgan	Salisbury	NC	28138 US	2/13/2022
Steve McNabb	Salisbury	NC	28147 US	2/13/2022
Alan Fowler	Salisbury	NC	28144 US	2/13/2022
Ashli Catlett	China Grove	NC	28023 US	2/13/2022
Elizabeth Gentry	Salisbury	NC	28147 US	2/13/2022
Donald McClain	Salisbury	NC	28144 US	2/13/2022
Lyn Beaver	Salisbury	NC	28144 US	2/13/2022
Christopher Derrick	Salisbury	NC	28144 US	2/13/2022
Tracey Roper	Davidson	NC	28036 US	2/13/2022
Jeff Beaver	Salisbury	NC	28144 US	2/13/2022
Aleksandr Witt	Salisbury	NC	28147 US	2/13/2022
Jeff Childress	Charlotte	NC	28211 US	2/13/2022
Sarah Michalec	Salisbury	NC	28144 US	2/13/2022
Andrew Chambers	Advance	NC	27006 US	2/13/2022
Dawn Speagle	Salisbury	NC	28144 US	2/13/2022
Jesse Hammill	Salisbury	NC	28144 US	2/13/2022
Melody Lee	Salisbury	NC	28147 US	2/13/2022
Matthew Weaver	Salisbury	NC	28146 US	2/13/2022
Gail Williams	Salisbury	NC	28144 US	2/13/2022
Grey Ward	Salisbury	NC	28144 US	2/13/2022
Ann Ellis	Salisbury	NC	28144 US	2/13/2022
Franco Goodman	Salisbury	NC	28144 US	2/13/2022
Angela Murphy	Salisbury	NC	28144 US	2/13/2022
Leslie Cataldo	Salisbury	NC	28144 US	2/13/2022
Kendall Nagy	Salisbury	NC	28144 US	2/13/2022
Taylor Ellerbee	Salisbury	NC	28144 US	2/13/2022
Lindsay Triplett	Salisbury	NC	28147 US	2/13/2022
Allison Dunkin	Salisbury	NC	28144 US	2/13/2022
Nancy Billings	Salisbury	NC	28144 US	2/13/2022
Mary Goodman	Salisbury	NC	28146 US	2/13/2022
Steven Butler	Salisbury	NC	28144 US	2/13/2022
Kristen Plummer	Salisbury	NC	28144 US	2/13/2022
John Crawford	Salisbury	NC	28146 US	2/13/2022
Kristen Trexler	Salisbury	NC	28144 US	2/14/2022
Tanya Freirich	Salisbury	NC	28147 US	2/14/2022
G.G Webb	Salisbury	NC	28144 US	2/14/2022
Cameo Chamberlain	Salisbury	NC	28144 US	2/14/2022
Jon Palmer	Salisbury	NC	28144 US	2/14/2022
Melody Moxley	Salisbury	NC	28144 US	2/14/2022
Stephen Black	Salisbury	NC	28147 US	2/14/2022
Nanette Buehrer	Salisbury	NC	28144 US	2/14/2022
Lisa Trainor	Salisbury	NC	28147 US	2/14/2022
Robin Fisher	Salisbury	NC	28144 US	2/14/2022
			20177 03	2/ 14/ 2UZZ

Meredith Honeycutt	Salisbury	NC	28144 US	2/14/2022
Kari Frick	Salisbury	NC	28144 US	2/14/2022
Kathryn Carlson	Mooresville	NC	28117 US	2/14/2022
Neil Buehrer	Salisbury	NC	28144 US	2/14/2022
Allison Ogden	Salisbury	NC	28144 US	2/14/2022
Donna Childress	Salisbury	NC	28147 US	2/14/2022
Digna Freirich	Salisbury	NC	28147 US	2/14/2022
Teague Stacey	Salisbury	NC	28144 US	2/14/2022
Traci Jordan	Salisbury	NC	28146 US	2/14/2022
Tommy Parr	Salisbury	NC	28144 US	2/14/2022
Laura Storey	Salisbury	NC	28144 US	2/14/2022
Donna Culler	Salisbury	NC	28144 US	2/14/2022
Michelle Spieler	Salisbury	NC	28144 US	2/14/2022
Kenneth Culler	Salisbury	NC	28144 US	2/14/2022
Christopher McCoy	Salisbury	NC	28144 US	2/14/2022
Owen Teague	Salisbury	NC	28147 US	2/14/2022
Cindy DeLorenzo	Salisbury	NC	28147 US	2/14/2022
Jonathan Behrooz	Salisbury	NC	28144 US	2/14/2022
Michele Sloop	Salisbury	NC	28146 US	2/14/2022
Amanda Morgan	Salisbury	NC	28147 US	2/14/2022
Shawn Gill	Salisbury	NC	28147 US	2/14/2022
Joan Bolick	Salisbury	NC	28146 US	2/14/2022
Michael King	Salisbury	NC	28144 US	2/14/2022
John Ellis	Salisbury	NC	28144 US	2/14/2022
Tamara Fisher	Salisbury	NC	28146 US	2/14/2022
Carly Shelton	Salisbury	NC	28146 US	2/14/2022
Charles Taylor	Salisbury	NC	28144 US	2/14/2022
Tichica King	Salisbury	NC	28144 US	2/14/2022
John Cuthbertson	Salisbury	NC	28144 US	2/14/2022
Frances Edwards	Salisbury	NC	28147 US	2/14/2022
Debbie Collins	Salisbury	NC	28144 US	2/14/2022
Meredith Poor	Salisbury	NC	28144 US	2/14/2022
Shari Graham	Salisbury	NC	28144 US	2/14/2022
Heather Coarsey	Salisbury	NC	28144 US	2/14/2022
Gerald Cochran	Salisbury	NC	28144 US	2/14/2022
Vanessa Jones	Salisbury	NC	28144 US	2/14/2022
Brenda Munday	Salisbury	NC	28144 US	2/14/2022
Rita Little	Kannapolis	NC	28083 US	2/14/2022
Trinity Moss	Salisbury	NC	28202 US	2/14/2022
Shannon Bergland	Salisbury	NC	28144 US	2/14/2022
Anne Maxey	Salisbury	NC	28147 US	2/14/2022
Michael Mills	Salisbury	NC	28147 US	2/14/2022
Jennifer Hudson	Salisbury	NC	28146 US	2/14/2022
P Bodnar	Salisbury	NC	28147 US	2/14/2022
Raquel Dufour	Salisbury	NC	28144 US	2/14/2022
Edward Whitney	Salisbury	NC	28146 US	2/14/2022
Max Fisher	Salisbury	NC	28147 US	2/14/2022
Mia Taggart	Salisbury	NC	28144 US	2/14/2022
Phyllis Taggart	Gastonia	NC	28056 US	2/14/2022
Madison Rusher	Salisbury	NC	28144 US	2/14/2022
Joseph Taggart	Salisbury	NC	28144 US	2/14/2022
Joy Hartle	Salisbury	NC	28144 US	2/14/2022
Hannah Holben	Salisbury	NC	28144 US	2/14/2022
Wells III Thurman	Salisbury	NC	28144 US	2/14/2022
	*			

Melanie Miller	Salisbury	NC	28144 US	2/14/2022
Autumn Shano	Salisbury	NC	28147 US	2/14/2022
Daniel Taggart	Salisbury	NC	28647 US	2/14/2022
Randall Pinkston	Salisbury	NC	28144 US	2/14/2022
Thomas Knauf	Salisbury	NC	28144 US	2/14/2022
Susan Cloninger	Salisbury	NC	28144 US	2/14/2022
E Behrooz	Salisbury	NC	28 1 44 US	2/14/2022
Jennifer Isenberg	Salisbury	NC	28144 US	2/14/2022
Thomas R	Salisbury	NC	28146 US	2/14/2022
Mary Steinman	Salisbury	NC	28144 US	2/14/2022
Sherie Noble	Mocksville	NC	27028 US	2/14/2022
Christopher Cook	Salisbury	NC	28144 US	2/14/2022
Sharon Agee	Salisbury	NC	28144 US	2/14/2022
Douglas Neves	Salisbury	NC	28144 US	2/14/2022
Allyson Neves	Salisbury	NC	28144 US	2/14/2022
Dan Kennerly	Salisbury	NC	28144 US	2/14/2022
Lisa Edwards	Salisbury	NC	28144 US	2/14/2022
Marc Hoffman	Salisbury	NC	28144 US	2/14/2022
Angela Graham	Salisbury	NC	28147 US	2/14/2022
Susan Whitaker	Salisbury	NC	28144 US	2/14/2022
Jan Trexler	Salisbury	NC	28144 US	2/14/2022
Pam Bloom	Salisbury	NC	28144 US	2/14/2022
Bob Pharr	Salisbury	NC	28144 US	2/14/2022
Nick Gerald	Raleigh	NC	27606 US	2/14/2022
Judith Qureshi	Salisbury	NC	28144 US	2/15/2022
Tiffany Wallace	Salisbury	NC	28144 US	2/15/2022
Penny Timberlake	Salisbury	NC	28147 US	2/15/2022
lvy Brisbin	Durham	NC	27713 US	2/15/2022
Kristen Paustian	Salisbury	NC	28147 US	2/15/2022
Beverly Fowler	Salisbury	NC	28144 US	2/15/2022
Jean Barbee	Salisbury	NC	28147 US	2/15/2022
Anne Hoffman	Salisbury	NC	28144 US	2/15/2022
Gregory Williams	Salisbury	NC	28147 US	2/15/2022
Joe Koontz	Salisbury	NC	28144 US	2/15/2022
Eva Collins	Spencer	NC	28159 US	2/15/2022
Samantha McCarty	Salisbury	NC	28144 US	2/15/2022
Jennifer Williams	Salisbury	NC	28155 US	2/15/2022
Robert W. Collins III	Salisbury	NC	28144 US	2/15/2022
Tina Godwin	Charlotte	NC	28202 US	2/15/2022
Adrienne James	Salisbury	NC	28144 US	2/15/2022
Greg Beam	Salisbury	NC	28144 US	2/15/2022
Haley Benware	Salisbury	NC	28144 US	2/15/2022
Kyna Grubb	Salisbury	NC.	28144 US	2/15/2022
Janiah Hall	Henderson	NC	27537 US	2/15/2022
Ronda Miller	Salisbury	NC	28146 US	2/15/2022
Mallory Braun	Salisbury	NC	28144 US	2/15/2022
Susan Williams	Salisbury	NC	28144 US	2/15/2022
Amy Shellhorn	Salisbury	NC	28147 US	2/15/2022
Corey Basinger	Salisbury	NC	28146 US	2/15/2022
Leon Newman	Salisbury	NC	28144 US	2/15/2022
Myra Tannehill	Woodleaf	NC	27054 US	2/15/2022
Jenn Seuss	Salisbury	NC	28144 US	2/15/2022
Charles White	Salisbury	NC	28147 US	2/15/2022
Bobby MacClary	Salisbury	NC	28147 US	2/15/2022

Helen Bailey	Salisbury	NC	28144 US	2/15/2022
Erica Taylor	Salisbury	NC	28144 US	2/15/2022
Ritchie Mauney	Salisbury	NC	28146 US	2/15/2022
Judy Behrooz	Salisbury	NC	28146 US	2/15/2022
Bethany Fortner	5alisbury	NC	28144 US	2/15/2022
Marsha Pruitt	Salisbury	NC	28144 US	2/15/2022
MISTY CONNOR	Salisbury	NC	28144 U5	2/15/2022
Thomas Richard	Salisbury	NC	28147 US	2/15/2022
Victoria Curran	Salisbury	NC	28144 US	2/15/2022
Alexandra Fisher	Salisbury	NC	28144 US	2/15/2022
Greg Shields	Salisbury	NC	28144 US	2/15/2022
Anne Knauf	Salisbury	NC	28144 US	2/15/2022
Maggie B	Salisbury	NC	28144 US	2/15/2022
Tyler Frick	Salisbury	NC	28144 US	2/15/2022
Tom Fisher	Salisbury	NC	28144 US	2/15/2022
Madison Currin	Salisbury	NC	28144 US	2/15/2022
Anson Castelvecchi	Salisbury	NC	28144 US	2/15/2022
Nancy Zimmerman	Salisbury	NC	28144 US	2/15/2022
Lynn Frick	Salisbury	NC	28144 US	2/15/2022
Dwayne Harris	Salisbury	NC	28147 US	2/15/2022
David Potts	Salisbury	NC	28144 US	2/15/2022
Mary Zigmont	Salisbury	NC	28144 US	2/15/2022
Alexander Black	Salisbury	NC	28147 US	2/15/2022
ANNA Stoner	Salisbury	NC	28144 US	2/15/2022
Rebekah Stamey	Salisbury	NC	28147 US	2/15/2022
, Brittany Kurtz	Salisbury	NC	28144 US	2/15/2022
MOLLY BRONSON	Salisbury	NC	28146 US	
Carol Vannoy	Kannapolis	NC	28083 US	2/15/2022 2/15/2022
Mary Himes	Salisbury	NC	28147 US	
Robin Shepard	Salisbury	NC	28147 US	2/15/2022
K. Shepard	Salisbury	NC	28144 US	2/15/2022
Mikell Reynolds	Salisbury	NC	28144 US	2/15/2022
Robert Collins	Salisbury	NC		2/15/2022
Lori Goodnight	Salisbury	NC	28144 US	2/15/2022
eah Lannon	Boone	NC	28144 US	2/15/2022
Amy Miller	Salisbury		28607 U5	2/15/2022
Sary Veach		NC	28144 US	2/15/2022
(ari Comadoli	salisbury	NC	28144 US	2/15/2022
ames Comadoll	Salisbury	NC	28144 US	2/15/2022
saiah Jones	Salisbury	NC	28144 US	2/15/2022
	Salisbury	NC	27455 US	2/15/2022
Susan Carlton	Salisbury	NC	28144 US	2/16/2022
Courtney Haslett	Salisbury	NC	28144 US	2/16/2022
lyan Honeycutt	Salisbury	NC	28144 US	2/16/2022
/like Wheeler	Salisbury	NC	28144 US	2/16/2022
fritt Hunsucker	Salisbury	NC	28144 US	2/16/2022
lisa Cabrera	5alisbury	NC	28147 US	2/16/2022
ylvia Bailey	Salisbury	NC	28147 US	2/16/2022
heryl van der Poel	5alisbury	NC	28146 US	2/16/2022
eamus Donaldson	5alisbury	NC	28144 U5	2/16/2022
/laryja Mee	Salisbury	NC	28144 US	2/16/2022
ryn Harris	Salisbury	NC	28144 US	2/16/2022
príl Anthony	5alisbury	NC	28144 US	2/16/2022
ustin Rocker	Apex	NC	27502 US	2/16/2022
ouglas Byrd	Salisbury			2/10/2022

Nick Rocker	Durham	NC	27703 US	2/16/2022
Richard Callahan	Charlotte	NC	28213 US	2/16/2022
Brandi Roby	Salisbury	NC	28147 US	2/16/2022
Kate O'Steen	Salisbury	NC	28144 US	2/16/2022
P.L. Stiles	Salisbury	NC	28146 US	2/16/2022
Nan Fisher	Salisbury	NC	28146 US	2/16/2022
Lindsey Antosek	Salisbury	NC	28144 US	2/16/2022
Cathy Griffin	Charlotte	NC	28211 US	2/16/2022
Susan Williams	Salisbury	NC	28144 US	2/16/2022
Tony Thomas	Huntersville	NC	28078 US	2/16/2022
Benjamin King	Summerfield	NC	273S8 US	2/16/2022
Michelle Patterson	Mount Ulla	NC	28125 US	2/16/2022
Mary Aron	Salisbury	NC	28144 US	2/16/2022
Kathleen Seybold	Salisbury	NC	28144 US	2/16/2022
Troy Beaver	Salisbury	NC	28144 US	2/16/2022
Nichole Benjamin	Salisbury	NC	28147 US	2/16/2022
Elizabeth Rummage	Salisbury	NC	28144 US	2/16/2022
Rick Anderson	Salisbury	NC	28144 US	2/16/2022
Sarah Sanders	Mount Ulla	NC	28125 US	2/16/2022
Allison Wilson	Salisbury	NC	28144 US	2/16/2022
Margaret Dees	Salisbury	NC	28144 US	2/16/2022
Cheri DANIELS	Salisbury	NC	28147 US	2/16/2022
fredna dowell	Salisbury	NC	28144 US	2/16/2022
Ashley Medina	Salisbury	NC	28144 US	2/16/2022
Christopher Payne	Salisbury	NC	28146 US	2/16/2022
Hunter Basinger	Salisbury	NC	28146 US	2/16/2022
Amy Basinger	Salisbury	NC	28146 US	2/16/2022
Justin Hedrick	Salisbury	NC	28147 US	2/16/2022
Alijah Broom	Salisbury	NC	28144 US	2/16/2022
Tammy Baker	Woodleaf	NC	27054 US	2/16/2022
Ernest Kirchin	Salisbury	NC	28144 US	2/16/2022
Shelley Evans	, Denton	NC	27239 US	2/16/2022
, Frank Gentry	Salisbury	NC	28144 US	2/16/2022
Glenn Taylor	Salisbury	NC	28144 US	2/16/2022
, Cindy Noell	Salisbury	NC	28147 US	2/16/2022
Kristen Colwell	Salisbury	NC	28144 US	2/16/2022
Cathy Triplette	Salisbury	NC	28146 US	2/16/2022
Lauren Whaley	Salisbury	NC	28144 US	2/16/2022
Stephanie Flowe	Salisbury	NC	28147 US	2/16/2022
Cynthia Staats	Salisbury	NC	28144 US	2/16/2022
Marianna H. Swaim	Salisbury	NC	28144 US	2/16/2022
Lisa Mather	Salisbury	NC	28147 US	2/16/2022
ELEANOR ANDREWS	Salisbury	NC	28144 US	2/16/2022
Pamela White	Salisbury	NC	28144 US	2/16/2022
lan White	Salisbury	NC	28144 US	2/16/2022
Lorie Jackson	Salisbury	NC	28144 US	2/17/2022
Meredith Reamer	Salisbury	NC	28144 US	2/17/2022
Jewell Mayberry	Salisbury	NC	28144 US	2/17/2022
Landrum Kelly	High Point	NC	27265 US	2/17/2022
Paul Sullivan	Salisbury	NC	28144 US	2/17/2022
Katie Routh	Lexington	NC	27295 US	2/17/2022
Brenda Dangerfield	Salisbury	NC	28144 US	2/17/2022
Debbie Barnhardt	Salisbury	NC	28147 US	2/17/2022
Don Fortner	Charlotte	NC	28202 US	
· · · · · · · · · · · · · · · · · · ·	Sharrotte			2/17/2022

Cheryl Sofix Sallsbury NC 28144 US 2/17/202 Allie 3 llings Sallsbury NC 29144 US 2/17/202 Eoxly Ford Sallsbury NC 28144 US 2/17/202 Eoxly Ford Sallsbury NC 28144 US 2/17/202 Sheila Mulkey Sallsbury NC 28144 US 2/17/202 Mariun Harman Sallsbury NC 28144 US 2/17/202 Mariun Harman Sallsbury NC 28144 US 2/17/202 Sheila Freeze Sallsbury NC 28144 US 2/17/202 Angela Allen Sallsbury NC 28146 US 2/17/202 Howard White Sallsbury NC 28146 US 2/17/202 Gray Stout AlA Charlotte NC 28211 US 2/17/202 Charles Whatey Salisbury NC 28346 US 2/17/202	
Early Ford Salisbury NC 78144 US 2/17/202 Sheila Milkey Salisbury NC 28147 US 2/17/202 Mariun Harman Salisbury NC 28147 US 2/17/202 Mariun Harman Salisbury NC 28144 US 2/17/202 Sheila Freeze Salisbury NC 28147 US 2/17/202 Angela Allen Salisbury NC 28147 US 2/17/202 Howard White Salisbury NC 28146 US 2/17/202 Gray Stout AlA Charlotte NC 28211 US 2/17/202 Charles Whaley Salisbury NC 28346 US 2/17/202	
Sheila Mulkey Salisbury NC 28147 US 2/17/202 Mariun Harman Salisbury NC 28147 US 2/17/202 Sheila Freeze Salisbury NC 28147 US 2/17/202 Sheila Freeze Salisbury NC 28147 US 2/17/202 Angela Allen Salisbury NC 28146 US 2/17/202 Howard White Salisbury NC 28147 US 2/17/202 Gray Stout AlA Charlotte NC 28211 US 2/17/202 Charles Wealey Salisbury NC 28346 US 2/17/202	
Marium Harman Salisbury NC 28144-05 7/17/202 Sheila Freeze Salisbury NC 28144-05 2/17/202 Angela Allen Salisbury NC 28146-05 2/17/202 Howard White Salisbury NC 28147-05 2/17/202 Gray Stout AlA Charlotte NC 28211-05 2/17/202 Charles Wiraley Salisbury NC 28346-05 2/17/202	
Sheila Freeze Salisbury NC 28144 US 7/17/202 Angela Allen Salisbury NC 28147 US 2/17/202 Angela Allen Salisbury NC 28146 US 2/17/202 Howard White Salisbury NC 28147 US 2/17/202 Gray Stout AlA Charlotte NC 28211 US 2/17/202 Charles Wiraley Salisbury NC 28346 US 2/17/202	
Angela Allen Salisbury NC 28146 US 2/17/202 Howard White Salisbury NC 28146 US 2/17/202 Gray Stolet AIA Charlotte NC 28211 US 2/17/202 Charles Whatey Salisbury NC 28211 US 2/17/202	
Howard White Salikbury NC 28146 US 2/17/202 Howard White Salikbury NC 28147 US 2/17/202 Gray Stout AIA Charlotte NC 28211 US 2/17/202 Charles Whatey Salikbury NC 28346 US 2/17/202	
Gray Stout AIA Charlotte NC 28211 US 2/1//202 Charles Wiraley Splisbury NC 28346 US 2/1//202	
Charles Whatey Solisbury NC 28346-05 2/17/202	
20140 01 2/1/////	
Maria Maria and Anna Anna Anna Anna Anna Anna Anna	2
Steve Shuping Salabory NC 28146-05 2/17/202	2
David Hurst Sauscury NC 78144 US 2/17/202	2
Mary Reth Walser Salisbury NC 28144 US 2/17/202	2
Tracy Dameli Salisbury NC 28144 US 2/17/202	
Cara Reavis Salisbury NC 28144 US 2/17/202	
Maria Corpic Greenville NC 29605-US 2/17/202	
Kerry Knops Solisbury NC 28144 US 7/17/202	
Suzanne Yost Salisbury NC 28144 US 2/17/202	
Carla Winders Charlotte NC 28217 US 2/17/202	
Adaiyn Yost Salixbury NC 28144 US 2/18/202	
Susan Cooliny NC 28146 US 2/18/202	
Kara Bostian Harmony NC 28634-US 2/18/202	
aronau Égia hanna an	
Kimberla Hohen Colon of State State	
Like Shirpauli Manada Shirpauli Andrea Shirpauli Andrea Shirpauli	
take sh hault Kannapolis NC 28083 US ?/18/202.	2



NOTICE OF PUBLIC HEARING

Salisbury City Council will hold a public hearing Tuesday, April 5, 2022 during its 6:00 p.m. meeting to consider the following request. The April 5, 2022 City Council meeting will be held in a hybrid format and the public may participate in person or by electronic means. Anyone who wishes to speak via Zoom during the hearing regarding the request must sign-up by 5:00 p.m. on Tuesday, April 5, 2022 by contacting Kelly Baker at <u>kbake@salisburync.gov</u>. Information on accessing the meeting will be available on the City's website at <u>www.salisburync.gov</u>. The meeting can also be viewed on the City's livestream at <u>www.salisburync.gov/webcast</u> or the City's Twitter account at <u>https://twitter.com/CitySalisburyNC.</u>

DISTRICT MAP AMENDMENT:	<u>CD-07-2021</u>
Project Title:	Dollar General
Petitioner(s):	Teramore Development, LLC
Owner(s):	Belle Realty Development Co.
Representative(s) or Developer(s)	Daniel Almazan
Address:	Corner of Old Mocksville Rd and 7 th Street Ext.
Tax Map - Parcel(s):	Tax Map: 325, Parcel(s): P/O 005
Size / Scope:	1.679 acres
Location:	Located at the corner of Old Mocksville Rd and 7th Street Ext.

REQUEST:

Request to amend the Land Development Ordinance and Land Development District Map by rezoning approximately 1.679 acres to be subdivided off of the existing 4.44 acre tract at the corner of Old Mocksville Rd and 7th Street Ext. from Neighborhood Mixed-Use (NMX) with a General Development Overlay (GD-A) to Corridor Mixed-Use (CMX) with a Conditional District (CD) Overlay for the proposed 10,664 square foot retail development Master Plan.

A copy of the above petition (<u>including the Master Plan</u>) is available for public review at Development Services (132 North Main Street). Anyone wishing a copy, or additional information, should call 704-638-5208. Written comments may be submitted by mailing a letter to the City Clerk, P.O. Box 479, Salisbury, NC 28145 or by e-mail to kbake@salisburync.gov. Written correspondence received before the meeting will be forwarded to the City Council.

Citizens interested in the proposal are invited to participate in the public hearing. Changes may be made in the above proposal as a result of debate, objection, or discussion.

This the day of March 17, 2022.

CITY COUNCIL OF THE CITY OF SALISBURY, NORTH CAROLINA

BY: Kelly Baker, MMC Administrative Services Director/City Clerk ZONING PERMIT SITE PLAN CD-07-2021 DOLLAR GENERAL





0 OLD MOCKSVILLE RD PID: 325 P/O 005 CURRENT ZONING: NMX-GDA PROPOSED ZONING: CMX-CD

PARCEL_ID	OWNNAME	TAXADD1	CITY	STATE	ZIPCODE
324 164	SALISBURY RACQUET CLUB INC	470 MAINSAIL RD	SALISBURY	NC	28146-1401
325 005	BELLE REALTY DEVELOPMENT CO	PO BOX 102	SALISBURY	NC	28145-0102
325 392	MCMILLAN J ALLEN &	2209 OLD MOCKSVILLE RD	SALISBURY	NC	28144
325C310	NEVES DOUGLAS & WF	616 CAMELOT DR	SALISBURY	NC	28144-9418
324 002	SCIORTINO JENNIFER &HUS	2765 7TH ST	SALISBURY	NC	28144
324 106	SCHOFIELD JOHN C	5 NORTH ROAD CIR	SALISBURY	NC	28144-6907
325 130	WISEMAN HELEN REBECCA	2216 OLD MOCKSVILLE RD	SALISBURY	NC	28144
325 00301	SALISBURY CITY OF	PO BOX 479	SALISBURY	NC	28145-0479
325 250	WISEMAN WILLIAM A & WF	2210 OLD MOCKSVILLE RD	SALISBURY	NC	28144
325C342	BELLE REALTY DEVELOPMENT CO	301 N MAIN ST	SALISBURY	NC	28145-0102
3.25E+15	HARMAN JEFFERY DOUGLAS	109 RUGBY RD	SALISBURY	NC	28144
325C341	WEST BRADFORD R	608 CAMELOT DR	SALISBURY	NC	28144
3.25E+14	VILLAGRANA HUGO &WF	105 RUGBY RD	SALISBURY	NC	28146-0000
3.25E+16	CHAMBERLAIN SCOTT M & WF	113 RUGBY RD	SALISBURY	NC	28144
324 003	SELLS KIRBY A & WF	4335 CAUBLE RD	SALISBURY	NC	28144-1529

	NC	
324 164 SALISBURY RACQUET CLUB INC 470 MAINSAIL RD SALISBURY NO		28146-1401
325 005 BELLE REALTY DEVELOPMENT CO PO BOX 102 SALISBURY NO	NC	28145-0102
325 392 MCMILLAN J ALLEN & 2209 OLD MOCKSVILLE RD SALISBURY N	NC	28144
325C310 NEVES DOUGLAS & WF 616 CAMELOT DR SALISBURY NO	NC	28144-9418
324 002 SCIORTINO JENNIFER & HUS 2765 7TH ST SALISBURY NO	NC	28144
324 106 SCHOFIELD JOHN C 5 NORTH ROAD CIR SALISBURY NO	NC	28144-6907
325 130 WISEMAN HELEN REBECCA 2216 OLD MOCKSVILLE RD SALISBURY NO	NC	28144
325 250 WISEMAN WILLIAM A & WF 2210 OLD MOCKSVILLE RD SALISBURY NO	NC	28144
325C342 BELLE REALTY DEVELOPMENT CO 301 N MAIN ST SALISBURY NO	NC	28145-0102
3.25E+15 HARMAN JEFFERY DOUGLAS 109 RUGBY RD SALISBURY NO	NC	28144
325C341 WEST BRADFORD R 608 CAMELOT DR SALISBURY NO	NC	28144
3.25E+14 VILLAGRANA HUGO &WF 105 RUGBY RD SALISBURY NO	NC	28146-0000
3.25E+16 CHAMBERLAIN SCOTT M & WF 113 RUGBY RD SALISBURY NO	NC	28144
324 003SELLS KIRBY A & WF4335 CAUBLE RDSALISBURYNo	NC	28144-1529
MARIANNA SWAIM 405 BECK ROAD SALISBURY NO	NC	28144



Salisbury City Council Statement of Consistency & Zoning Recommendation

DISTRICT MAP AMENDMENT:	CD-07-2021
Project Title:	CD-07-2021 Dollar General
Petitioner(s):	Teramore Development, LLC
Owner(s):	Belle Realty Development Company
Representative (s) or Developer (s)	Daniel Almazan, Teramore Development
Tax Map - Parcel(s):	325 005
Size / Scope:	Proposal is to subdivide and rezone an approximate 1.679 acre parcel of the existing 4.44 acre parcel.
Location:	Parcel is located in the at the corner of Old Mocksville Road and 7 th Street Extension

REQUEST:

Request to amend the Land Development District Map by rezoning one (1) parcel at the corner of Old Mocksville Road and 7th Street Extension being Tax Map 325 Parcel 005 from NEIGHBORHOOD MIXED USE (NMX) WITH A GD-A OVERLAY TO CORRIDOR MIXED USE (CMX) and establishing a new CONDITIONAL DISTRICT OVERLAY (CD) for the development of a 10,664 SQ. FT. GENERAL RETAIL STORE

STATEMENT OF CONSISTENCY & RECOMMENDATION:

The Salisbury City Council held a public hearing and reviewed the petition on March 1, 2022. The Council finds that the rezoning petition of the aforementioned parcel is CONSISTENT with the Salisbury Vision 2020 Comprehensive Plan, is reasonable, and in the public interest due to consistency with:

Policy N-7:	N-7: Appropriately located, designed, and scaled stores and services providing basic necessities to residents of the City's older neighborhoods shall be encouraged.
Policy C-26:	C-26: Neighborhood serving businesses shall be designed at a residential scale and character.

AN ORDINANCE AMENDING THE LAND DEVELOPMENT DISTRICT MAP OF THE CITY OF SALISBURY, NORTH CAROLINA, REZONING APPROXIMATELY 1.679 ACRES OF UNNUMBERD PARCEL AT THE CORNER OF OLD MOCKSVILLE ROAD AND 7TH STREET EXTENSION (TAX MAP 325 PARCEL P/O 005) FROM NEIGHBORHOOD MIXED USE (NMX) WITH A GD-A OVERLAY TO CORRIDOR MIXED USE (CMX) AND CREATING A CONDITIONAL DISTRICT OVERLAY (CD). (PETITION NO. CD-07-2021)

WHEREAS, a petition to rezone the properties described herein was properly filed by the City of Salisbury; and

WHEREAS, the Salisbury Planning Board, an advisory board to the Salisbury City Council, reviewed the rezoning petition on February 22, 2022, unanimously voted to recommend denial of the submittal, and stated that the request is inconsistent with the Vision 2020 Comprehensive Plan; and

WHEREAS, the City Council held a properly-noticed public hearing at the regularly-scheduled City Council meeting of April 5, 2022; and

WHEREAS, the City Council hereby finds and determines that adoption of an Ordinance to rezone the property described herein, is reasonable and is in the public interest. The proposal is fundamentally consistent with the goals, objectives, and policies of the Vision 2020 Comprehensive Policies N-7: Appropriately located, designed and scaled stores and services providing basic necessities to residents of the city's older neighborhoods shall be encouraged; and C-26: Neighborhood serving businesses shall be designed at a residential scale and character.

NOW THEREFORE BE IT ORDAINED by the City Council of the City of Salisbury, North Carolina:

SECTION 1. That property identified in the City of Salisbury and Rowan County as a portion of Tax Map 325 Parcel(s) P/O 005 including those abutting rights-of-way and reaching to the respective centerlines, as designated on the official property identification maps of Rowan County, is hereby rezoned to 'CMX' with the establishment of a new Conditional District 'CD' Overlay pursuant to the approved CD Master Plan.

SECTION 2. PERMITTED USES (PRIMARY): The permitted use is restricted to the proposed use of a 10,664 sq. ft. retail store as permitted in the provisions of the 'CMX' base district. All other SUP/CD uses require issuance of a Special Use Permit or an Amendment to this Conditional District (CD) Overlay.

SECTION 3. DEVELOPMENT CONDITIONS: That the following conditions are applicable to the development proposal associated with this Ordinance (see above, Section 2, Development Documents) within the Conditional District (CD) Overlay:

• Approval is restricted to the proposed general retail use not to exceed 10,664 sq. ft.

SECTION 4. DEVELOPMENT DOCUMENTS: That as permitted by the Land Development Ordinance, the development documents associated with this Conditional District (CD) Overlay may establish alternatives to specific provisions of the Land Development Ordinance; however, where alternatives are not provided, those and all other applicable Land Development Ordinance provisions remain applicable for any and all development within this Conditional District (CD) Overlay.

SECTION 5. That improvements (public and/or private) for Stormwater drainage, streets, water and sewer shall be designed and installed in accordance with applicable City and Salisbury-Rowan Utilities standards and policies. Layouts shown on the approved, stamped, and signed Development Documents are considered schematic and may require administrative revision(s) upon review of engineering drawings or details (Construction Documents).

SECTION 6. That all Ordinances, or parts of Ordinances, in conflict with this Ordinance are hereby repealed to the extent of such conflict.

SECTION 7. That this Ordinance shall be effective from and after its passage.

Salisbury City Council Agenda Item Request Form
Please Select Submission Category: 🗌 Public 🗌 Council 🔲 Manager 🖾 Staff
Requested Council Meeting Date: 04/05/2022
Name of Group(s) or Individual(s) Making Request: Community Planning Services
Name of Presenter(s): Teresa Barringer, Development Services Manager
Requested Agenda Item: CD-02-2022 Goodman Millwork – 201 Lumber Street, Parcel ID 018 005
Description of Requested Agenda Item: CD-02-2022 Request to rezone one (1) parcel at 201 Lumber Stree (PID 018 005) from Light Industrial (LI) to Light Industrial (LI) creating a Conditional District (CD) Overlay request an exception of the Land Development Ordinance as permitted by Section 15.23.
Attachments: Xes INo
Fiscal Note: (If fiscal note requires approval by finance department because item exceeds \$100,000 or is related to grant funds, please fill out signature blocks for finance at bottom of form and provide supporting documents)
Action Requested of Council for Agenda Item: (Please note if item includes an ordinance, resolution or petition) Council to consider adopting an ordinance to rezone the subject parcel as requested. Contact Information for Group or Individual: Teresa Barringer, tbarr@salisburync.gov, 704-638-5210
Consent Agenda (item requires no discussion and will be voted on by Council or removed from the consent
agenda to the regular agenda)
agenda to the regular agenda) Regular Agenda (item to be discussed and possibly voted on by Council)
Regular Agenda (item to be discussed and possibly voted on by Council)
Regular Agenda (item to be discussed and possibly voted on by Council) FINANCE DEPARTMENT INFORMATION:

Salisbury City Council Agenda Item Request Form



Approved

Delayed

Declined

Reason:



Planning & Zoning Analysis

CASE NO.	CD-02-2022
Project Title:	Goodman Millwork
Petitioner(s)	Franco Goodman, Goodman Millwork, Inc.
Owner(s)	Same as above
Representative(s)	Same as above
Address	201 Lumber St
Tax Map & Parcel(s) Size / Scope Location	018 005 Approximately 7.98 acres Located at the intersection of Lumber Street and S Railroad Street.
PETITIONER REQUEST	
Request:	Petition proposes to maintain the base district zoning of Light Industrial (LI) while creating a new Conditional District (CD) Overlay to allow an addition to the existing building with an exception request to the LDO Dimensional Requirements outlined in LDO 2.4.D.2. The proposal is seeking approval of an alternate design to allow for 2.82 ft. front building setback for the building addition.
Staff Comments:	The proposed addition to the existing primary structure is a 20 ft. x 25 ft. = 500 sq. ft. area, disturbing approximately 0.0125 acres.
Is the use permitted in the base Zoning without the Conditional District Overlay?	No. The proposed setback for the building addition is not permitted in the LI zoning district, resulting in the request for an alternate design exception as allowed in Section 15.23 of the Land Development Ordinance.
Base Zoning District Descriptions <i>Existing:</i>	LI: Light Industrial
Proposed:	LI/CD: Light Industrial / Conditional District Overlay
Development Type:	Addition to existing building adding 20 ft. x 25 ft. = 500 sq. ft.



Planning & Zoning Analysis

Residential Density:	N/A
Intensity:	N/A

CHARACTER OF AREA

Overview:

The 7.98 acre site consists of multiple buildings used for a Light Industrial business.

Surrounding Land Use(s) & Zoning:

Location	Existing Land Uses	Existing Zoning
North of area	Single family homes	CMX
East of area	Commercial business	LI
South of area	Commercial business	LI
West of area	Single family homes	СМХ

INFRASTRUCTURE & CIVIC/COMMUNITY FACILITIES

Public Schools:	Elementary: Elizabeth Koontz Elementary School Middle: Knox Middle School High: Salisbury High School
Fire District:	City of Salisbury Station 2
Utilities Water & Sewer:	Water lines are located along Mildred Ave and partially on Lumber St. Sewer lines are located along the parcel's Eastern edge and across one portion of the parcel. No changes to utilities are proposed.
Transportation <i>Transit:</i>	The parcel is served by City of Salisbury Transit Route 1.



Planning & Zoning Analysis

Property Access(s):	Access to the site is provided from Lumber Street.
Public Improvements:	N/A
COMPREHENSIVE & AREA PLANS	
Applicable Plans:	Vision 2020 Comprehensive Plan
Applicable Policies & Objectives	Although not specifically called out, this request is NOT inconsistent with the policies and vision statements of the Vision 2020 Comprehensive Plan.
TRC & PLAN REVIEW	
TRC Meeting:	The Conditional District petition and associated Master Plan were first reviewed by the city's Technical Review Commission (TRC) on February 17, 2022. Staff, the Planning Board Liaison, Dennis Rogers, and other reviewing agencies recommended approval of the master plan with no revisions.
Conditional District Alternative Design Request(s)	
Setback dimensions:	This plan proposes an alternative to the minimum internal setback dimension by requesting a 2.82' setback for the addition to existing building.
Planning Board Recommendation:	This proposal was presented to Planning Board at their courtesy hearing on February 22, 2022. After deliberation, the Planning Board unanimously recommended approval with the alternative design stating proposal is not 'inconsistent' with the Vision 2020 Comprehensive Plan as submitted.



The Salisbury Planning Board held a virtual meeting on Tuesday, February 22th 2022, at 4 p.m. with the following being present:

GUESTS: Michael Fox, Dionne Brown, Ken Miller, Justin Church, Eva Nelson, Diane Fisher, Aaron Towns, Richard Kirkland, and Ben Fisher; Adam Fiorenza, Woody Coley, Christopher Kouri, Yolanda Brisco, Greg Welsh.

PRESENT: John Struzick, Tim Norris, John Schaffer, Bill Burgin, Dennis Rogers, Jayne Land, P.J. Ricks, Jon Post, and Yvonne Dixon

STAFF: Teresa Barringer, Elizabeth Burke, Graham Corriher, Hannah Jacobson, and Emily Vanek

WELCOME GUESTS AND VISITORS

John Schaffer, Chair, called the Planning Board meeting to order at 4 p.m. on 2/22/2022

STAFF PRESENTATION CASE NO. CD-07-2021 DOLLAR GENERAL Petitioner(s): Daniel Almazan (applicant); Teramore Development, LLC Property Owner: Belle Realty Development Co. Parcel(s): 325 005 Current Zone: Neighborhood Mixed- Used (NMX)

Rezoning Request

Request to rezone (1) parcel, 325 005; from Neighborhood Mixed Use (NMX) / GD-A Overlay to Corridor Mixed Use (CMX) with a Conditional District Overlay (CD).

Applicable Policy

Vision 2020

Policy N-7: Appropriately located, designed and scaled stores and services providing basic necessitates to residents of the city's older neighborhoods shall be encouraged.

Policy C-26: Neighborhood serving businesses shall be designed at residential scale and character.

DISCUSSION

Mrs. Barringer conducted a staff presentation to provide the details and purpose of the case; listing the exception requests:

- Allow the front setback to exceed the maximum by right 75ft setback associated with LDO Chapter 5
- Allow one inner lot connectivity point rather than the two required by LDO Chapter 10
- Allow opaque windows along the street façade to vary from LDO Chapter 5

Mr. Schaffer mentioned this case, again, is requesting spot zoning with in an existing spot zone. As requested from the board previously, Mrs. Barringer discussed the history of the existing zoning and associated cases for background and clarification. The board and staff then discussed the difference in previsions regarding NMX and CMX. Mrs. Barringer also confirmed that the plans will have a condition listed to keep NMX development restrictions if the CMX rezoning request is accepted. The board and Mrs. Barringer discussed the petition from the surrounding community.

Mr. Norris inquired about future road development and Mrs. Barringer responded that she is not aware of any future plans for road improvements and that this project did not require a Traffic Impact Analysis or road improvements from NCDOT due to the projected low volume traffic increase if the Dollar General were to proceed. The board expressed their concerns related to the minimum amount of space (road/lane width) provided on the road for the additional tractor trailer traffic with little room for error, in addition to the already present sense of unsafe conditions on Old Mocksville Rd.

Ms. Ricks inquired about what the notification radius was for the surrounding areas and if there was any feedback from the surrounding commercial business owners. Mrs. Barringer responded that notifications were mailed to properties within 250 ft. of all boundaries of the property including the commercial businesses in reference, but no input was provided from said businesses.

Mr. Michael Fox, law offices located at 400 Bellemeade, Suite 800, St Greensboro NC 27401, introduced the team associated with Daniel Almazan (applicant) and Teramore Development, LLC team. Mr. Almazan, applicant representative, presented the specifics regarding the site selection, new store's intent, layout, and the purpose of the rezoning and conditional district request. Mr. Almazan explained the main intent is to bring fresh produce to the area that the standard Dollar General stores do not provide and within a convenient distance/ drive time.

Ms. Dionne Brown, located at 4600 Marriot Dr Raleigh NC 27612, with Davenport Engineering, presented a technical memorandum related to traffic impacts because it was mentioned by the community as a concern. Mrs. Brown mentioned, that based off the data collected, the roads' existing conditions would not be heavily impacted regarding additional traffic. Ms. Brown mentioned the only request regarding the roads is that the site access be located 100 ft away from the intersection. There was additional discussion regarding road lane widths, existing traffic, and

projected traffic related to the Dollar General. Mr. Justin Church, located at 1520 Meadow view Dr Wilkesboro NC 28697, provided insight and clarification regarding the steps Dollar General took to ensure that the necessary research, applicable specifically to said site, was conducted to ensure all requirements and concerns were addressed.

Mr. Ken Miller, located at 13801 Reese Blvd W Huntersville NC 28078, spoke in regard to potential crime issues brought up during the community meeting. Mr. Miller stated that, based on other Dollar Generals and similar retail stores, there would be no significate crime impacts compared to the existing crime in the area. The board and Mr. Miller discussed the difference between larceny and robbery for clarification of the data provided by Mr. Miller's study and proceeded to discuss the researches findings regarding crime and road safety.

Mr. Richard Kirkland, land appraiser located at 9408 Northfield Ct Raleigh, NC 27603, explained that all existing Dollar Generals are within and/or near residential areas with no impacts, negative or positive, to surrounding land values. He also stated that, Dollar Generals are usually a harmonious use to residential areas and proceeded to explain how the proposed use is harmonious to the specific site in discussion.

Mr. Fox reiterated and closed out what the project representatives discussed and stated that all comments that were able to be addressed were addressed through studies and research.

Mr. Ben Fisher, located at 215 Sells Rd Salisbury NC 28144, spoke as a concerned local resident. Mr. Fisher stated that he is for sustainable smart growth but that the Dollar General does not meet that definition. He also mentioned that the proposed use does not meet vision 2020.

Ms. Eva Nelson, located at 101 Sterling Ct, reiterated that she is in favor of responsible growth and development that is safe and secure. She does not believe the proposed Dollar General meets responsible growth, development, or the intent of Vision 2020 for neighborhood business development.

Ms. Susan Cloninger, located at 2100 7th St Ext., discussed the current hazards of the road she resides on. She does not believe the Dollar General will be a benefit the community, but escalate the lack of safety.

Mr. Joseph Trainer, located at 126 Sterling Ct, expressed his concerns related to current road conditions and how it is unsafe. He explained that the infrastructure does not support the various modes of transportation currently so he is unsure how it will support the additional traffic from tractor trailers for the Dollar General.

Mr. Robert Timberlake, located at 615 Trexler Loop, discussed the absence of need for another Dollar General or grocery store in the area. He also wanted to reiterate the previous discussion stating that the road is difficult to drive on with a standard motor vehicle let alone a tractor trailer. He also mentioned that he is for responsible growth within the city, but the Dollar General is not a part of that.

Ms. Susan Coole, 26 Polo Dr, further expressed her concern for the safety on old Mocksville road. She stated that there is enough room for two cars to pass each other safely, but there are no shoulders and a deep drop off each side. There is no place to pull over or move out the way for larger vehicles and has already caused multiple accidents. Ms. Coole does not support the Dollar General or additional traffic that comes with it.

Ms. Diane Fisher, located at Eleven N Rd, expressed her concern of the drastic shift that is being proposed for the property. She discussed how the request does not meet the intent of Vision 2020 and her lack of support for the Dollar General development. Ms. Fisher also highlighted that the case is spot zoning and strongly effects the surrounding areas.

Mr. Aaron Towns, located at 101 Rugby Rd, shared his concerns regarding the road safety and the potential increase of commercial traffic.

Mr. Fox mentioned that the Dollar general would bond out the curbs and gutters work through the city. Mr. Rogers asked about the water and sewer costs and Mrs. Barringer stated the developer would pay for the full cost of the required sewer extension and any associated taps.

Ms. Land inquired about sidewalks and Mrs. Barringer responded that due to site specific restrictions the developer took the option to pay-in-lieu. Ms. Dixon and staff discussed food deserts compared to food oasis and asked for that to be considered.

Ms. Land further expressed her concern for the spot zoning. Mrs. Barrigner highlighted that the applicant was made fully aware of the opposing view of spot zoning along with other possible considerations prior to bring the case to the board and the applicant requested to proceed.

Mr. Burgin and Mr. Post mentioned the intent of the existing zone and the input of the community showing that the development may not benefit the surrounding area if the community does not support it. The board further discussed the spot zoning, the other zoning options, and the compatibility of each.

MOTION

Mr. Struzick made a motion to deny the CD-07-2021 Dollar General case due to the various safety concerns and the case's inconsistency with the intent of Vision 2020. Second by Mr. Post. All voted AYE.

Mr. Rogers made a motion to continue after 7:00. Mr. Struzick Second. All voted Aye. The meeting proceeded with community input.

CASE NO. Z-01-2022 HARRISON RD

Petitioner(s): Adam Fiorenza (petitioner) Property Owner: Edwards Timber Co Inc. Parcel(s): 450 001 Current Zone: General Residential (GR-6)/ Heavy Industrial (HI)

Rezoning Request

Request to rezone (1) parcel from General Residential (GR-6) / Heavy Industrial (HI) to General Residential (GR-6)

Applicable Policy

Vision 2020

"Housing" Vision Statement: We see a multitude of housing choices, ranging from single-family homes, to townhouses, to garage apartments, to apartments over downtown shops or the neighborhood corner store. We see neighborhoods with several different well-designed housing types for all incomes where the elderly, young families, singles and others share experiences and help one another.

Policy N-18: As new neighborhoods are developed, a mixture of housing types/sizes/prices shall be encouraged within the bounds of each neighborhood planning area.

DISCUSSION

Ms. Burke conducted a staff presentation to provide the details and purpose of the case. The board and Ms. Burke discussed the existing zoning and surrounding areas. Ms. Burke wanted to highlight that the lot already exists as majority residential zoning and the request is to clean up the split zoning. She also mentioned that although there is no transition zone between the residential and heavy industrial zoning, landscaping provisions will apply for buffer purposes. Mr. Burgin inquired about existing infrastructure and if it was installed with the intent for heavier development such as heavy industrial. Mrs. Barringer stated that this area does not have the larger mains that are normally associated with heavier development. Mrs. Barringer also mentioned that the existing heavy industrial site currently meets the setback provisions of the LDO if the request was approved. Staff also mentioned the developers will be voluntarily annexing in. The board and staff further discussed the city limits and ETJ limits.

Mr. Fiorenza further explained the projects intent and discussed the lots existing conditions such as wet lands and other site specific restraints.

MOTION

Mr. Burgin made a motion to approve the Z-01-2022 Harrison Rd case as submitted, meeting the intent of Vision 2020. Second by Ms. Ricks. All voted AYE.

CASE NO. Z-02-2022 HENDERSON GROVE CHURCH RD

Petitioner(s): Woody Coley; Trammel Crow Company

Property Owner: Thomas Eller, Steve Safrit, Barbara Safrit, Evelyn Fowler (owners); Nancy Shue (owner)

Parcel(s): 407 014, 015

Current Zone: Rowan County zoning I-85 Economic Development District-Corporate Park District (85-ED-3)

Μ

Rezoning Request

Request to rezone (2) parcels from Rowan County zoning I-85 Economic Development District-Corporate Park District (85-ED-3) to City of Salisbury zoning Light Industrial (LI)

Applicable Policy

Vision 2020

Policy I-8: The Interstate 85 corridor, including the roadways feeding into the interstate, shall be a focus of coordinated land use policy and capital investments for the development of quality industry.

DISCUSSION

Ms. Burke conducted a staff presentation to provide the details and purpose of the case. Mr. Post and Ms. Burke further discussed the intent of the proposal for clarification. Mr. Schaffer inquired about notices and Ms. Burke confirmed that the typical 250 ft adjoined notices were mailed out and a community meeting was also held by the petitioner. The board and staff discussed the conversations that took place during the community meeting and the outcome/ effectiveness. Ms. Burke and Ms. Land discussed the county and city's definitions of Light Industrial.

Mr. Ricks made a motion to continue the meeting for the remainder of the items. Mr. Struzick Second. All voted Aye. The meeting proceeded with community input.

Mr. Coley introduced his team and the intended buyer, Trammel Crow Company. Mr. Kouri provided further insight on the intent of the rezoning and Mr. Welsh presented the proposed project, if the rezoning were to get approved. He explains the project's compatibility with the surrounding area and site specific details related to future development. Mr. Coley presented renderings illustrating the potential site layout and discussed the benefits of Trammel Crow Company for the community.

Mr. Schaffer inquired about possible mitigations for environmental impacts. Mr. Coley expressed that for the nature of a light industrial development, the Trammel Crow site would be considered low impact. Mr. Coley further explained that due to the restrictions associated with wetlands, a lot of the site will consist of vegetation to serve a buffers.

Mr. Rogers inquired for clarification that the intended use would be sales and distribution. Mr. Coley confirmed that the intended tenant would be in the sales and distribution business, but that there are no recognized potential tenants at this time.

MOTION

Mr. Rogers made a motion to approve the Z-02-2022 Henderson Grove Church Rd case as submitted, meeting the intent of Vision 2020. Second by Ms. Ricks. All voted AYE.

CASE NO. CD-02-2022 210 LUMBER ST Petitioner(s)/ Property Owner: Franco Goodman, Goodman Millwork, Inc. Parcel(s): 018 005 Current Zone: Light Industrial (LI)

Rezoning Request

Request to rezone (1) parcel from Light Industrial (LI) to Light Industrial (LI) with a Conditional District Overlay (CD) for an addition to existing building.

DISCUSSION

Mr. Burgin recused himself from case CD-02-2022 210 Lumber St as he is assisting with the proposal.

Mrs. Barringer conducted a staff presentation to provide the details and purpose of the case. She explained the intent of the conditional district is to allow a 2.82 ft setback in a district that allows either 0 or 4 ft. The alternate design condition is being requested so that the new proposed paint booth addition can be aligned with the existing paint booth that was constructed prior to the LDO code.

Mr. Burgin provided insight on the project and background of the request for clarification on why the case is being presented to the board.

Ms. Land stated the request appears to be reasonable due to existing conditions.

MOTION

Ms. Land made a motion to approve the CD-02-2022 Henderson Grove Church Rd case as submitted, meeting the intent of Vision 2020. Second by Ms. Ricks. All voted AYE.

OTHER BUSINESS

ADJOURN 7:35

John Schaffer, Chair

Sheighla Temple, Secretary

<u>CD-02-2022:</u> 201 LUMBER ST PID: 018 005

<u>Petitioners</u>: Franco Goodman <u>Representatives</u>: Franco Goodman <u>Property Owner</u>: Goodman Lumber Co. Inc.





Petition CD-02-2022

Current Zoning

- Light Industrial (LI)

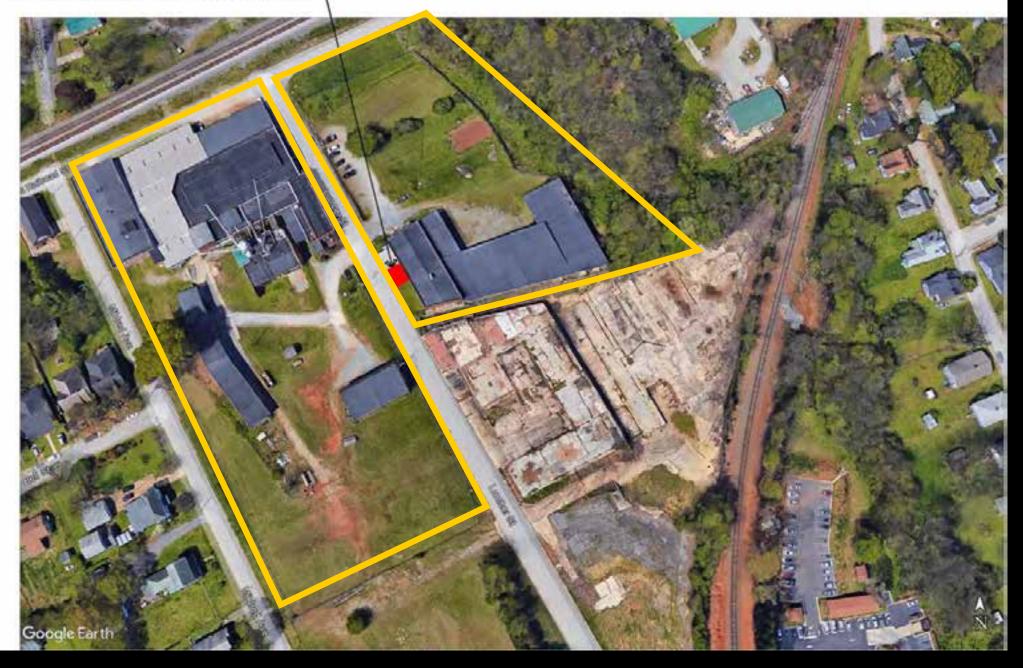
Proposed Zoning

- Light Industrial (LI) / CD Overlay (CD)

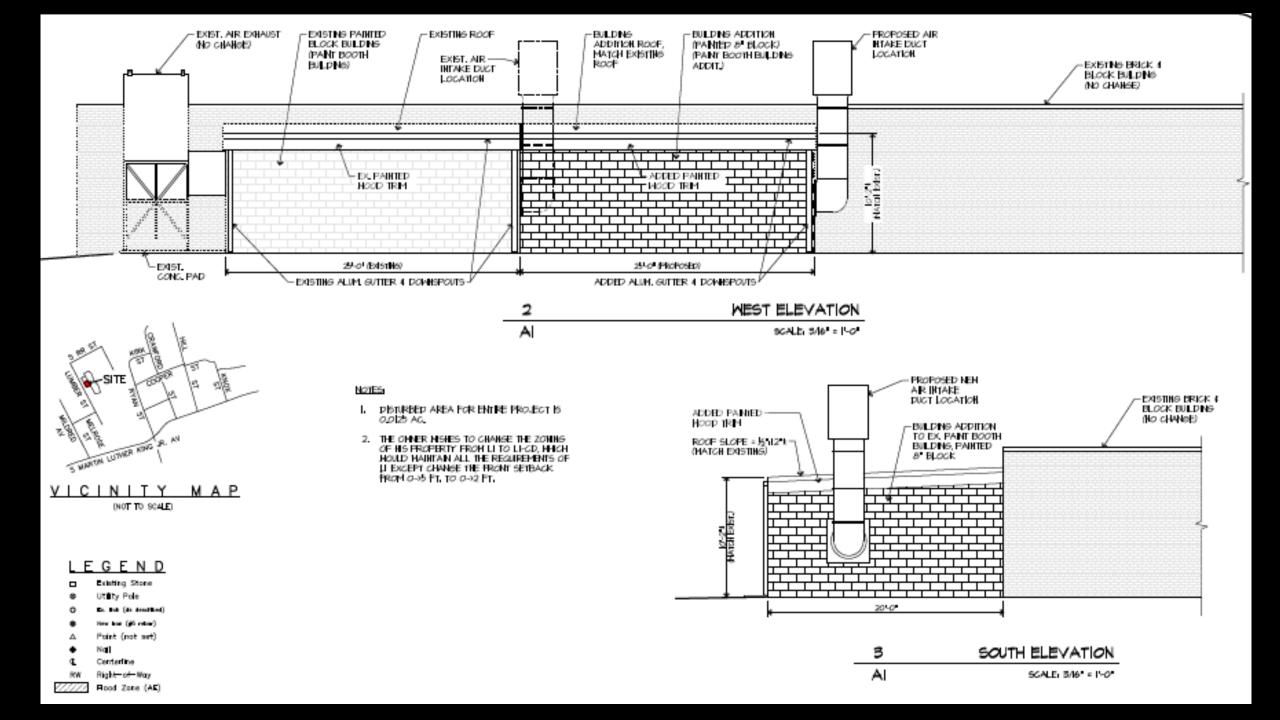
Proposed development for an addition to the existing building.



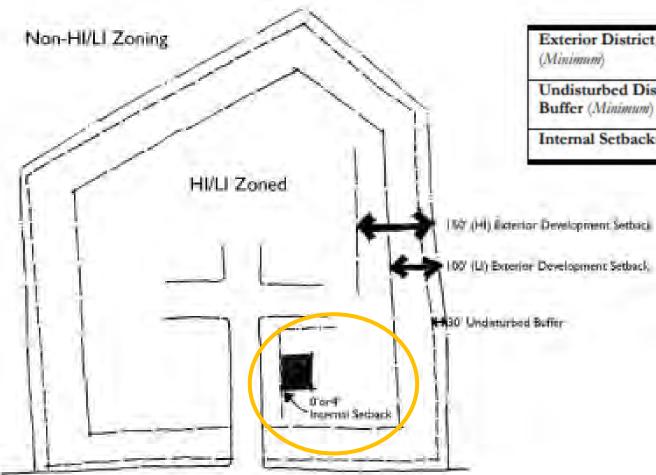
PROPOSED PAINT BUILDING ADDITION -







LDO 2.4.D.2

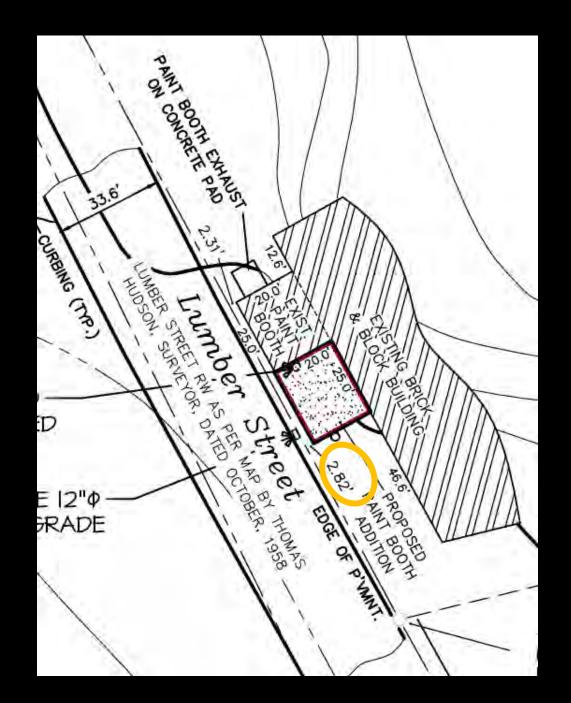


2. Lot, Building, and Accessory Structure Dimensional Requirements:

	LI All Structures	HI All Structures
Exterior District/Development Setback (Minimum)	100 fr.	150 ft.
Undisturbed District/Development Buffer (Minimum)	30 ft.	30 ft.
Internal Setbacks (Minimum)	0 ft. or 4 ft.	0 ft. or 4 ft.

Server.

est:



Vision 2020 Policies

Although not specifically called out, this request is not 'inconsistent' with the policies and vision statements of the Vision 2020 Comprehensive Plan.



Planning Board Courtesy Hearing was held February 22, 2022.

Planning Board voted unanimously to recommend approval as submitted with a motion stating the master plan is 'not inconsistent' with the Vision 2020 Comprehensive Plan.





NOTICE OF PUBLIC HEARING

Salisbury City Council will hold a public hearing Tuesday, April 5, 2022 during its 6:00 p.m. meeting to consider the following request. The April 5, 2022 City Council meeting will be held in a hybrid format and the public may participate in person or by electronic means. Anyone who wishes to speak via Zoom during the hearing regarding the request must sign-up by 5:00 p.m. on Tuesday, April 5, 2022 by contacting Kelly Baker at <u>kbake@salisburync.gov</u>. Information on accessing the meeting will be available on the City's website at <u>www.salisburync.gov</u>. The meeting can also be viewed on the City's livestream at <u>www.salisburync.gov/webcast</u> or the City's Twitter account at <u>https://twitter.com/CitySalisburyNC.</u>

DISTRICT MAP AMENDMENT:	CD-02-2022
Project Title:	Goodman Millwork
Petitioner(s):	Franco Goodman, Goodman Millwork, Inc.
Owner(s):	Same as above
Representative(s) or Developer(s)	Same as above
Address:	201 Lumber Street
Tax Map - Parcel(s):	Tax Map: 018, Parcel(s): 005
Size / Scope:	7.98 acres
Location:	Located at the intersection of Lumber and South Railroad Streets.

REQUEST:

Request to amend the Land Development Ordinance (LDO) and Land Development District Map to rezone (1) parcel being approximately 7.98 acre at 201 Lumber Street by maintaining the base zoning district of Light Industrial (LI) while creating a Conditional District (CD) Overlay for the proposed 500 square foot addition to the existing building by requesting an exception to the LDO Dimensional Requirements outlined in the LDO Chapter 2.4.D.2 for an alternate design.

A copy of the above petition (<u>including the Master Plan</u>) is available for public review at Development Services (132 North Main Street). Anyone wishing a copy, or additional information, should call 704-638-5208. Written comments may be submitted by mailing a letter to the City Clerk, P.O. Box 479, Salisbury, NC 28145 or by e-mail to kbake@salisburync.gov. Written correspondence received before the meeting will be forwarded to the City Council.

Citizens interested in the proposal are invited to participate in the public hearing. Changes may be made in the above proposal as a result of debate, objection, or discussion.

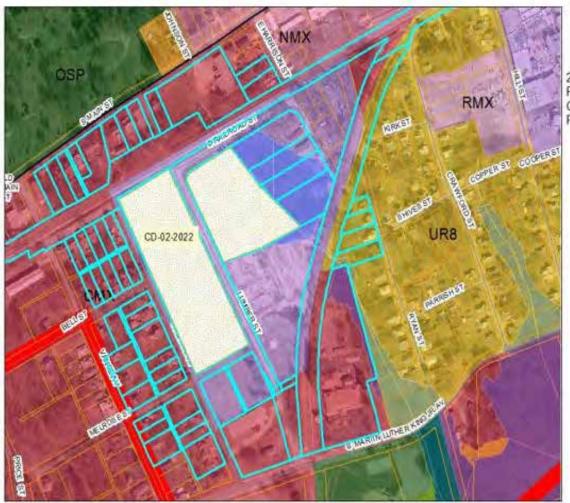
This the 17th day of March 2022.

CITY COUNCIL OF THE CITY OF SALISBURY, NORTH CAROLINA

BY: Kelly Baker, MMC Administrative Services Director/City Clerk

ZONING PERMIT SITE PLAN

CD-02-2022 201 LUMBER ST





201 LUMBER STREET PID: 018 005 CURRENT ZONING: LI PROPOSED: LI/CD

PARCEL_ID	OWNNAME	TAXADD1	CITY	STATE	ZIPCODE
017 021	ANDREWS SAFONDA L	1202 BELL ST	SALISBURY	NC	28144-6502
017 027	ARRIAZA JOSE LUIS AND WIFE	1920 ROSEMONT ST	SALISBURY	NC	28144-6824
017 031	BAKER KENNY & WF	155 EDEN PARK DR	CHINA GROVE	NC	28023-8002
017 056	BAKER RALPH LAMONT	216 S DEERFIELD CIR	SALISBURY	NC	28147-9708
017 032	BARAHONA JULIAN I	308 VANCE AV	SALISBURY	NC	28144-6526
018 023	BLANCO DANIEL	3 RYAN ST	SALISBURY	NC	28144-5620
017 163	BROWN DUKE C SR	460 CATFISH RD	RICHFIELD	NC	28137-6752
017 159	BROWN DUKE CAMERON SR	1230 PANTHER POINT RD	RICHFIELD	NC	28137-6775
017 162	BROWN WILLIE LEE	414 S MAIN ST	SALISBURY	NC	28144-4947
017 161	DBW INVESTMENT PROP II LLC	621 KEY ST APT 7	CHARLOTTE	NC	28208-2341
017 026	DEAN GLENDA DALE	313 MILDRED AVE	SALISBURY	NC	28144-6511
017 030	DIAZ-RAMIREZ JORGE &WF	101 HIDDEN CREEK DR	SALISBURY	NC	28147
017 166	EDWARDS FRANCYS DARLENE	1216 BELL ST	SALISBURY	NC	28144
018 210	EVERGREEN SR ACTIVITY CTR INC	1120 S MARTIN LUTHER KING JR A	SALISBURY	NC	28144
018 00501	EXPERT MANAGEMENT INC	535 MARRIOTT DR STE 500	NASHVILLE	TN	37214-5106
017 164	FOARD LISA DARLENE &	1204 BELL ST	SALISBURY	NC	28144
017 022	FULMAN COMPANY LLC	425 S FULTON ST	SALISBURY	NC	28144
015 427	GARVER MICHAEL JEFFREY &	101 E HARRISON ST	SALISBURY	NC	28144
017 198	GLASS DOOR INVESTMENTS LLC	4311 SCHOOL HOUSE COMMONS #21	HARRISBURG	NC	28075-7510
018 005	GOODMAN LUMBER CO INC	201 LUMBER ST	SALISBURY	NC	28145
014 422	GRAHAM SABRINA MCCLAIN	1227 SOUTH MAIN ST	SALISBURY	NC	28144-6425
018 221	GRAHAM WESLEY W	9 PINE TREE RD	SALISBURY	NC	28144
018 007	GRAHAM WILSON L TRUSTEE &	140 MIDSAIL RD	SALISBURY	NC	28146
017 058	HATLEY RONNIE D REV TRUST	121 WOODLAND DR	SALISBURY	NC	28146-8732
017 160	HAYES BRUCE	1209 S RAILROAD ST	SALISBURY	NC	28144-6523
018 025	HEDRICK JOSHUA B	4762 E HOLLYGROVE RD	THOMASVILLE	NC	27360-8530
014 425	JNM RENTALS LLC	110 OVERHILL DR	SALISBURY	NC	28144
017 023	JOHNSON RANDY J JR	73 CARTER CT NW	CONCORD	NC	28027
018 022	LINDER HAROED LEE & WF	2 RYAN ST	SALISBURY	NC	28144
014 424	MCDANIELS PATRICK & SPOUSE	1209 S MAIN ST	SALISBURY	NC	28144
014 423	MOORE CAROLINE ELIZABETH	1215 S MAIN ST	SALISBURY	NC	28144
017 028	MYRICK JAMES H ETAL	4208 OLD CONCORD RD	SALISBURY	NC	28146
017 029	MYRICK JAMES H ETAL	4208 OLD CONCORD RD	SALISBURY	NC	28146
NCR NCR	NORTH CAROLINA RAILROAD	2809 HIGHWOODS BLVD STE 100	RALEIGH	NC	27604
018 002	PARRA CARLOS ANTHONY	2440 LONG FERRY RD	SALISBURY	NC	28146
015 428	PLEITEZ JOSE B	1128 TERRACE DR	SALISBURY	NC	28146
017 06501	PROSPERITY PROPERTIES MANAGEMENT LLC	10117 RIVENDELL LN	CHARLOTTE	NC.	28269
017 024	RITCHEY ERIC & WF	307 MILDRED AVE	SALISBURY	NC	28144-6511
017 189	SALISBURY CITY OF	PO BOX 479	SALISBURY	NC	28145-0479
017 165	SCHUURMAN MARK P & WF	15 ALEXANDER CHAPEL DR	ASHEVILLE	NC	28804-9300
018 024	SILVERSEA REALTY LLC	3225 MCLEOD DR SUITE 100	LAS VEGAS	NV	89121
015 423	SOUTHEAST BEVERAGE DISTRIBUTING INC	1029 S MAIN ST	SALISBURY	NC	28144
017 190	UNKNOWN	UNKNOWN	UNKNOWN	NC	0
014 421	WARE JOHN R & WF	855 LITTLE CRANE COVE RD	SALISBURY	NC	28146-1243
017 063	WILLIAMS ISIAH A &WF	2425 STATESVILLE AV APT D301	CHARLOTTE	NC	28206-2597
RAILROAD	A DE MANAGER ANNA ANNA ANNA	그 가지 않는 것이 없었다. 이 가지 않는 것이 같이 많이 많다.			



Salisbury City Council Statement of Consistency & Zoning Recommendation

DISTRICT MAP AMENDMENT:

Project Title: Petitioner(s): Owner(s): Representative(s) or Developer(s) Tax Map - Parcel(s): Size / Scope: Location:

CD-02-2022

Goodman Millwork Franco Goodman, Goodman Millwork, Inc. Same as above Same as above 018 005 Approximately 7.98 acres encompassing one (1) parcel. Located at the intersection of Lumber Street and S Railroad Street.

REQUEST:

Request to amend the Land Development District Map by rezoning one (1) parcel at 201 Lumber Street (PID 018 005) from LIGHT INDUSTRIAL (LI) TO LIGHT INDUSTRIAL (LI) creating a new CONDITIONAL DISTRICT OVERLAY (CD) for the proposed 500 sq. ft. addition to existing building.

STATEMENT OF CONSISTENCY & RECOMMENDATION:

The Salisbury City Council held a public hearing and reviewed the petition on April 5, 2022. The Council finds that the rezoning petition of the aforementioned parcel is NOT INCONSISTENT with the Salisbury Vision 2020 Comprehensive Plan, is reasonable, and in the public interest due to consistency with:

This specific rezoning action is not inconsistent of the comprehensive plan nor violating the goals, objectives, or policies of the Vision 2020 Comprehensive Plan

AN ORDINANCE AMENDING THE LAND DEVELOPMENT DISTRICT MAP OF THE CITY OF SALISBURY, NORTH CAROLINA, REZONING APPROXIMATELY 7.98 ACRES OF 201 LUMBER STREET (TAX MAP 018 PARCEL 005) MAINTAINING THE BASE ZONING DISTRICT OF LIGHT INDUSTRIAL AND CREATING A CONDITIONAL DISTRICT OVERLAY (CD). (PETITION NO. CD-02-2022)

WHEREAS, a petition to rezone the properties described herein was properly filed by the City of Salisbury; and

WHEREAS, the Salisbury Planning Board, an advisory board to the Salisbury City Council, reviewed the rezoning petition on February 22, 2022, unanimously voted to recommend approval as submitted with the alternative design as submitted to allow the proposed setback of 2.82 ft. from the Lumber Street right-of-way as proposed stating the request meets the intent and is not inconsistent with the Vision 2020 Comprehensive Plan; and

WHEREAS, the City Council held a properly-noticed public hearing at the regularly-scheduled City Council meeting of April 5, 2022; and

WHEREAS, the City Council hereby finds and determines that adoption of an Ordinance to rezone the properties described herein, is reasonable and is in the public interest. The proposal is fundamentally consistent with the goals, objectives, and policies of the Vision 2020 Comprehensive Plan.

NOW THEREFORE BE IT ORDAINED by the City Council of the City of Salisbury, North Carolina:

SECTION 1. That property identified in the City of Salisbury and Rowan County as Tax Map 018 Parcel(s) 005 including those abutting rights-of-way and reaching to the respective centerlines, as designated on the official property identification maps of Rowan County, is hereby rezoned to maintain the base district zoning of Light Industrial (LI) while creating a Conditional District 'CD' Overlay pursuant to the approved CD Master Plan.

SECTION 2. PERMITTED USES (PRIMARY): All 'LI' base district primary uses that are Permitted or Permitted Subject to Additional Standards. All SUP/CD uses require issuance of a Special Use Permit or an Amendment to this Conditional District (CD) Overlay.

SECTION 3. DEVELOPMENT CONDITIONS: That the following conditions are applicable to the development proposal associated with this Ordinance (see above, Section 2, Development Documents) within the Conditional District (CD) Overlay:

• No Conditions Applied

SECTION 4. DEVELOPMENT DOCUMENTS: That as permitted by the Land Development Ordinance, the development documents associated with this Conditional District (CD) Overlay may establish alternatives to specific provisions of the Land Development Ordinance; however, where alternatives are not provided, those and all other applicable Land Development Ordinance provisions remain applicable for any and all development within this Conditional District (CD) Overlay. SECTION 5. That improvements (public and/or private) for Stormwater drainage, streets, water and sewer shall be designed and installed in accordance with applicable City and Salisbury-Rowan Utilities standards and policies. Layouts shown on the approved, stamped, and signed Development Documents are considered schematic and may require administrative revision(s) upon review of engineering drawings or details (Construction Documents).

SECTION 6. That all Ordinances, or parts of Ordinances, in conflict with this Ordinance are hereby repealed to the extent of such conflict.

SECTION 7. That this Ordinance shall be effective from and after its passage.

Salisbury City Council Agenda Item Request Form Manager **Please Select Submission Category: Public** | Council **Staff Requested Council Meeting Date:** 04/05/2022 Name of Group(s) or Individual(s) Making Request: Community Planning Services Name of Presenter(s): Teresa Barringer, Development Services Manager Requested Agenda Item: G-09-03 Gables at Kepley Farms Ph 6 **Description of Requested Agenda Item:** G-09-03 Request is to reinstate Phase 6 of The Gables of Kepley Farms that was originally part of the 2005 approved master plan identifying (10) single family lots. A 2014 revision to the master plan did not include the (10) lots resulting in this request for them to be reinstated. Yes Attachments: No Fiscal Note: (If fiscal note requires approval by finance department because item exceeds \$100,000 or is related to grant funds, please fill out signature blocks for finance at bottom of form and provide supporting documents) Action Requested of Council for Agenda Item: (Please note if item includes an ordinance, resolution or petition) Council to consider adopting an ordinance to rezone the subject parcel as requested. Contact Information for Group or Individual: Teresa Barringer, tbarr@salisburync.gov, 704-638-5210 **Consent Agenda** (item requires no discussion and will be voted on by Council or removed from the consent agenda to the regular agenda) **Regular Agenda** (item to be discussed and possibly voted on by Council) FINANCE DEPARTMENT INFORMATION: **Finance Manager Signature** Department Head Signature Budget Manager Signature ****All agenda items must be submitted at least 7 days before the requested Council meeting date***

For Use in Clerk's Office Only

Salisbury City Council Agenda Item Request Form



Approved

Delayed

Declined

Reason:



CASE NO.	G-09-03 Gables at Kepley Farm	
Petitioner(s)	Spencer Lane Construction LLC	
Owner(s)	Spencer & Janie Lane	
Representative(s)	Fred Bowers, Bowers Consulting	
Address	188 Sadie Lane Salisbury NC	
Tax Map & Parcel(s)	403 192	
Size / Scope	Approximately 4.04 acres	
Location	Off of the 2000 Block of Faith Road adjacent to the Gables at Kepley Farms Ph. 1-5	
PETITIONER REQUEST		
Request:	Request is to reinstate Phase 6 of The Gables of Kepley Farms for (10) single family lots originally part of the 2005 previously approved master plan.	
Staff Comments:	The request is a result of the previously approved Phase 6 of the Gables at Kepley Farms being changed to common area during the Phase 3 & 4 revisions approved in 2014. The owners, Spencer & Janie Lane are requesting the original (10) single family lots be reinstated as part of a new master plan. The owners will also pursue a voluntary annexation for this new phase.	
	The request was reviewed during the March 8, 2022 Planning Board courtesy hearing. After discussion and review, the Planning Board voted unanimously to recommend approval of G-09-03 to reinstate Phase 6 of the Gables at Kepley Farms stating the request meets the intent and is not in conflict with the Visions 2020 Comprehensive Plan.	
Uses:	The existing subdivision as well as the Phase 6 proposal will continue as an age restricted senior adult neighborhood.	

CHARACTER OF AREA



Overview:

Planning & Zoning Analysis

The parcel identified in this request consist of an approximate 4.044 acre tract. The request is to reinstate (10) single family lots that were proposed on the original 2005 master plan and to combine the existing private drive of Sadie Lane to the common space of Phase 1A.

The adjacent parcels to the south and west of the proposal are existing Phases of the Gables while the parcels north and east of the proposal are zoned Rural Residential (RR) and are single family uses.

Surrounding Land Use(s) & Zoning:

Location	Existing Land Uses	Existing Zoning
North of area	Single Family Residential	RR
East of area	Single Family Residential	GR-6
South of area	Single Family Residential	GR-6
West of area	Single Family Residential	GR-6



INFRASTRUCUTRE & CIVIC/COMMUNITY FACILITIES

Public Schools:	Elementary: Middle: High:	Granite Quarry Elementary Erwin Middle School East Rowan High School
Fire District:	Station 1	
Utilities <i>Water & Sewer:</i>	Petitioner will be extending water and sewer to the newly created parcels.	
Transportation <i>Transit:</i>	This site is not served by Public Transit	
Property Access(s):	The proposed subdivision will connect to the existing public street Stable Drive.	
Public Improvements:	The proposal will include the improvements of water and sewer infrastructure, storm system, and new public streets.	
ENVIRONMENT		
Topography / Hydrology:	The parcel is very structures have been	flat and even. Previously existing en demolished.
Flood Hazard / Streams / Wetlands:	This site is not encumbered by any streams, flood hazards, or wetlands as identified on the City's GIS maps.	
COMPREHENSIVE & AREA PLANS		
Applicable Plans:	Vision 2020 Comprehensive Plan	
Policy N-5:	New infill development shall be architecturally compatible with existing structures, landscape features and the streetscape within its vicinity. Efforts by neighborhood	



Planning & Zoning Analysis

associates to establish their own standards for development compatibility shall be encouraged.

The proposed master plan identifies the proposed construction will be consistent with the existing homes built in the existing phases. The Gables of Kepley Farms has an already established HOA.

Staff recommends approval of **G-09-03**, determining the request is NOT inconsistent with the goals, objectives, and policies of the Vision 2020 Comprehensive Plan.



The Salisbury Planning Board held a virtual meeting on Tuesday, March 8th, 2022, at 4 p.m. with the following being present:

GUESTS: Spencer Lane, Lanie Lane, Dean Earle, Mary Avery

PRESENT: John Schaffer, John Struzick, Jayne Land, Dennis Rogers, Bill Burgin, and Yvonne Dixon

STAFF: Teresa Barringer, Graham Corriher, and Hannah Jacobson

WELCOME GUESTS AND VISITORS

John Schaffer, Chair, called the Planning Board meeting to order at 3:50 p.m. on 3/08/2022

APPROVAL OF MINUTES

Planning Board Minutes of February 8th and 22nd, 2022 approved with recommended adjustments being met.

STAFF PRESENTATION CASE NO. G-09-2003 Petitioner(s)/Owner(s): Spencer Lane, Janie Lane, and Fred Bowers, Bowers Consulting Parcel(s): 403 192 Current Zone: General Residential (GR-6)

<u>Request</u>

Request to revise a previously approved Group Development to reinstate Phase 6 for 10 additional lots.

Applicable Policy

Vision 2020

Policy N-5: New infill development shall be architecturally compatible with existing structures, landscape features, and the streetscape within its vicinity. Efforts by neighborhood associates to establish their standards for development compatibility shall be encouraged.

DISCUSSION

Mrs. Barringer conducted a staff presentation to provide the details and purpose of the case. She stated the parcel identified in this request consists of an approximate 4.044 acre tract. Mrs. Barringer informed the board the request is to reinstate (10) single family lots that were proposed on the original 2005 master plan and to combine the existing private drive of Sadie Lane to the common space of Phase 1A. She continued, stating the adjacent parcels to the south and west of the proposal are existing Phases of the Gables while the parcels north and east of the proposal are zoned Rural Residential (RR) and are single family uses. Mr. Schaffer and Mrs. Barringer discussed the various access points and the lot layout. The board and staff discussed the history of the project and the previously approved Gables phase 6 providing the 10 lot addition. Rogers inquired about plans for future development in the area and Mrs. Lane responded that they do not have any plans currently for future development in the area. Mrs. Lane reiterated the details of the proposal and the intent of the request.

MOTION

Mr. Struzick made a motion to approve the G-09-2003 case, as submitted, meeting Vision 2020 Policy N-5. Second by Mr. Burgin. All voted AYE.

OTHER BUSINESS

ADJOURN 4:22

John Schaffer, Chair

Sheighla Temple, Secretary

<u>G-09-03</u> Gables At Kepley Farm Ph 6 PID: 403 192

<u>Petitioner</u>: Spencer Lane Construction, LLC <u>Representatives</u>: Spencer & Janie Lane Fred Bowers, Bowers Consulting <u>Property Owner</u>: Spencer Lane Construction LLC

> Request for revision of a previously approved Group Development Master Plan to reinstate (10) single family lots as previously approved on the original master plan

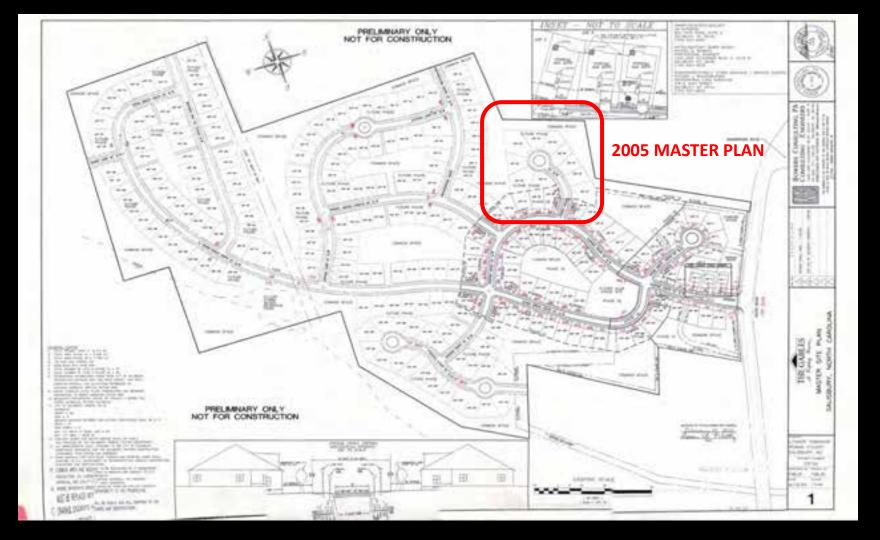




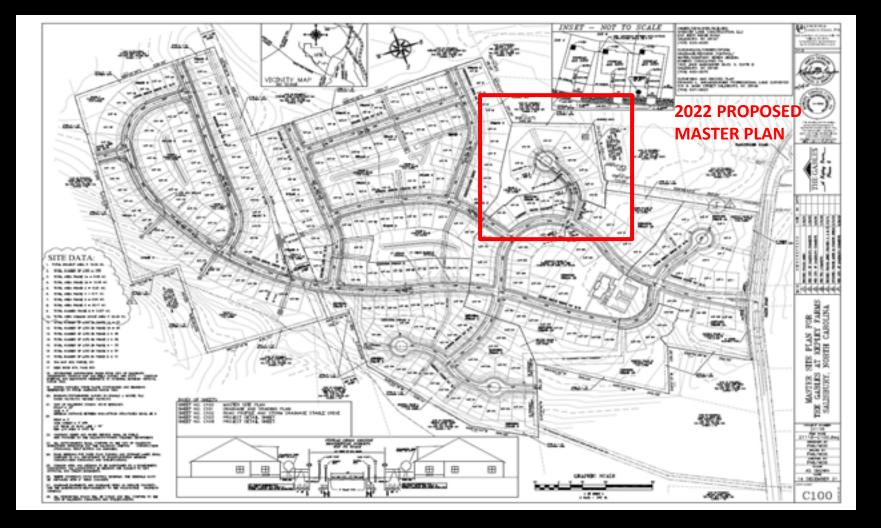












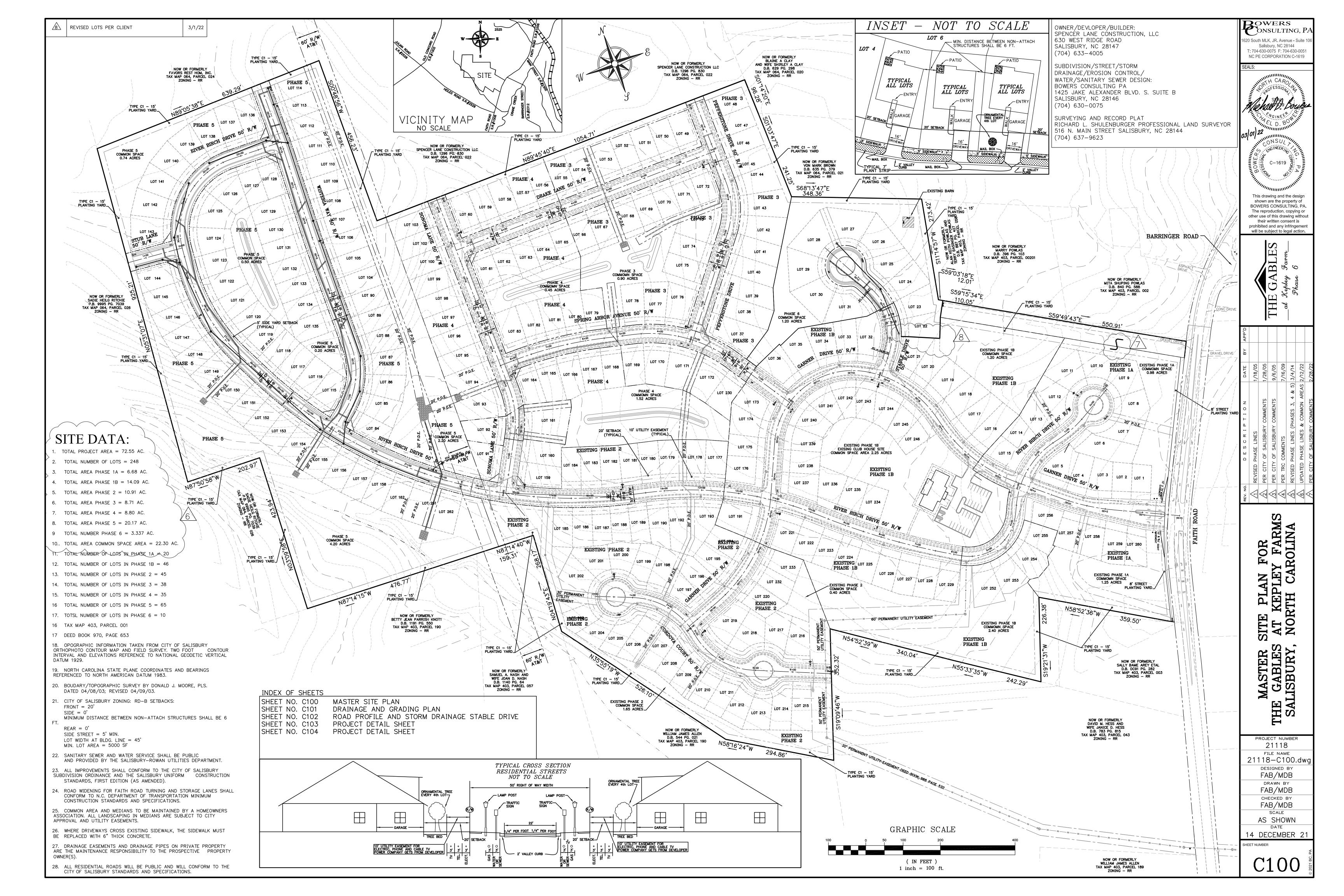
Vision 2020 Policies

 Policy N-5: New infill development shall be architecturally compatible with existing structures, landscape features and the streetscape within its vicinity. Efforts by neighborhood associations to establish their own standards for development compatibility shall be encouraged.



Planning Board Courtesy Hearing was held March 8, 2022.

Planning Board voted unanimously to recommend approval as proposed with a motion of "consistent with Vision 2020 Comprehensive Plan."





NOTICE OF PUBLIC HEARING

Salisbury City Council will hold a public hearing Tuesday, April 5, 2022, during its 6:00 p.m. meeting to consider the following rezoning petition. To remain consistent with limiting physical interactions and the potential spread of COVID-19, the regularly scheduled April 5, 2022 City Council meeting will be held in a hybrid format. Seating in Council Chambers will be limited. Anyone who wishes to speak virtually during the hearing regarding the request must sign-up by 5:00 p.m. on Tuesday, April 5, 2022 by contacting Kelly Baker at <u>kbake@salisburync.gov</u> or 704-638-5233. Information on accessing the meeting will be available on the City's website at <u>www.salisburync.gov</u>. The meeting can also be viewed on the City's livestream at <u>www.salisburync.gov/webcast</u> or the City's Twitter account at <u>https://twitter.com/CitySalisburyNC.</u>

DISTRICT MAP AMENDMENT:	<u>G-09-03</u>
Project Title:	Gables at Kepley Farms Ph 6
Petitioner(s):	Spencer & Janie Lane, Spencer Lane Construction, LLC
Owner(s):	Same as above
Representative (s) or Developer (s)	Janie Lane, Spencer Lane Construction, LLC
	Fred Bowers, Bowers Consulting
Address:	188 Sadie Lane
Tax Map - Parcel(s):	Tax Map: 403, Parcel(s): 192
Size / Scope:	4.04 acres
Location:	Located off of the 2000 block of Faith Road adjacent to the Gables at
	Kepley Farms Ph 1-5.

REQUEST:

Request to reinstate Phase 6 of the Gables of Kepley Farms that was part of the 2005 previously approved master plan proposing (10) single family home lots. The original design and use of a restricted senior adult neighborhood will continue for this phase.

A copy of the above petition (<u>including the Master Plan</u>) is available for public review at Development Services (132 North Main Street). Persons wishing a copy, or additional information, should call 704-638-5208. If persons would like to respond in writing, they may do so by mailing a letter to Development Services Division, P.O. Box 479, Salisbury, NC 28145 or by e-mail to tbarr@salisburync.gov. Written correspondence received before the meeting will be forwarded to the City Council.

Citizens interested in the proposal are invited to participate in the public hearing. Changes may be made in the above proposal as a result of debate, objection, or discussion.

This the day of March 17, 2022.

CITY COUNCIL OF THE CITY OF SALISBURY, NORTH CAROLINA

BY: Kelly Baker, MMC Administrative Services Director/City Clerk

ZONING PERMIT SITE PLAN

G-09-2003 GABLES PHASE VI





188 SADIE LANE PID: 403 192 CURRENT ZONING: GR6

+

PARCEL_ID	OWNNAME	OWN 2	TAXADD1	TAXADD2	CITY		ZIPCODE
403 00201	POWLAS GARRETTJEFFREY & WF	POWLAS LISA VUE	142 SAD IE LN		SAUSBURY	NC	28146-7434
403 192	SPENCER LANE CONSTRUCTION LLC		630 WRIDGE RD		SAUSBURY	NC	28147
403F007	HEGEEDWARD R & WF	HEGEJANEE	224 GARNER DR		SAUSBURY	NC	28146
403F016	CARTNER EVELYN N ETAL		412 GARNER DR		SAUSBURY	NC	28146
403F040	HENTY KATHY A		313 GARNER DR		SAUSBURY	NC	28146
403F041	HARPER KATHERINE ANN	HARPER CHARLES HJR	305 GARNER DR		SAUSBURY	NC	28146
403K009	HOLDERFIELD MARK ALLEN & WF	HOLDERFIELD GINA O	135 SP RING ESTATES CIR		SAUSBURY	NC	28146
403K010	EARN HARDT BAR BAR A E		447 PEPPERSTONE DR		SAUSBURY	NC	28146
403A 004	FUTRELL RICHARD D & WF	FUTRELL JUDY R	1955 FAI TH R D		SAUSBURY	NC	28146
403A 005	GODAIR BILLY DWAYNE & WF	GODALR TINA SAMPLES	1315 ALUSON CT		SAUSBURY	NC	28146
064020	CLAY BLAINEA & WF	CLAY SHIRLEY A	1880 FAI TH R D		SAUSBURY	NC	28146
064021	BROWN VON MARK		1940 FAITH RD		SAUSBURY	NC	28146-7353
403/014	BURGESS DAVID A & WF	BURGESS BRENDAE	401 DRAKELN		SAUSBURY	NC	28146
403/015	EI CHLER MARK N &	EICHLER BARBARA A TRUSTEES	402 SPRING ARBOR AV		SAUSBURY	NC	28146 0000
4031016	BARTLETT ELIZABETH R		405 SPRING ARBOR AV		SAUSBURY	NC	28146 5114
4031024	SPENCER LANE CONSTRUCTION LLC		630 WRIDGE RD		SAUSBURY	NC	28147
403K004	HOOKS DONNAB		483 PEPPERSTONE DR		SAUSBURY	NC	28146
403K005	HOYLE SHIRLEY BARBEE		477 PEPPERSTONE DR		SAUSBURY	NC	28146
403K013	DEV UN HUG H B & WF	DEVUN TERESA L	470 PEPPERSTONE DR		SAUSBURY	NC	28146
4031023	SPENCER LANE CONSTRUCTION LLC		630 W R IDGE RD		SAUSBURY	NC	28147
403K003	JACKSON STEPHEN		489 PEPPERSTONE		SALISBURY	NC	28147
403K006	HANNON PAULT		471 PEPPERSTONE DR		SAUSBURY	NC	28146
403K011	CARRIGAN DONALD L & WF	CARRIGAN SANDRAW	441 PEPPERSTONE DR		SAUSBURY	NC	28146
403K014	DUPREE JEAN MARIE		476 PEPPERSTONE LN		SAUSBURY	NC	28146
403K015	CLINE WAYNEM & WF	CLINE JAUDON T	480 PEPPERSTONE DR		SAUSBURY	NC	28146
403 002	SMITH BRANDON LEE & WF	SMITH HAILEY POWLAS	1950 FAITH RD		SAUSBURY	NC	28146-7353
403 058	POWLAS ALAN KEITH	POWLAS TERRY BASIN GER	158 SADIELN		SAUSBURY	NC	28146
403 050	SHILOH REFORMED CHURCH	OF FAITH	PO BOX 308		FAITH	NC	28041
	JACOBS ALONZA	UF FAITH	106 RIVER BIRCH DR		SAUSBURY	NC	28041
403 E 014						NC	28146 /4.28
403 E 015	PARKER PAULA		110 RIVER BIRCH DR		SAUSBURY		
403 E 016	HELMS KENNETH F &	HELMS LESLIE A	114 RIVER BIRCH DR		SAUSBURY	NC	28146-7438
403 E 017	KESLER HERMAN J & WF	KESLER WANDA L	118 RIVER BIRCH DR		SAUSBURY	NC	28146
403F001	GABLES AT KEPLEY FARMS	PROPERTY OWNERS ASSOCIATION	PO BOX 2647		SAUSBURY	NC	28145
403F006	TEETER PAUL C & W F	TEETER BARBARA J	220 GARNER DR		SAUSBURY	NC	28146-6326
403F008	SMITH JIMMIELEE		300 GARNER DR		SAUSBURY	NC	28146-0000
403F009	SNYDER RICHARD S & W F	SNYDER NOVELLA W	304 GARNER DR		SAUSBURY	NC	28146
403F015	CAUBLE ROBERT L & W.F.	CAUBLE CAROL S	408 GARNER DR		SAUSBURY	NC	28146
403F042	VATES FRANCES B		301 GARNER DR		SAUSBURY	NC	28146
403F043	HUNTER DIA NE P		223 GARNER DR		SAUSBURY	NC	28146 0000
403G 193	RANDLEMAN CYNTHIA A		302 RIVER BIRCH DR		SAUSBURY	NC	28146
403G 194	FULBRIGHT MICHELLEK		306 RIVERBIRCH DR		SAUSBURY	NC	28146-0000
403F013	BOWERS BRENDA EARNHARDT		400 GARNER DR		SAUSBURY	NC	28146 6327
403F014	THOMPSON JUDY A		404 GARNER DR		SAUSBURY	NC	28146
403F037	FECTEAU HEN RI LEON IDAS JOSEPH	FBC TEAU THERESA	411 GARNER DR		SAUSBURY	NC	28146
403/034	SPENCER LANE CONSTRUCTION LLC		630 W R IDGE RD		SAUSBURY	NC	28147
403K007	MARTIN SHERRY E		465 PEPPERSTONE DR		SAUSBURY	NC	28146
403K008	EAR LE JERRY DEAN JR & WF	EARLE JOAN RUSSELL	459 PEPPERSTONE DR		SAUSBURY	NC	28146
403 E 010	FOX BARBARA BOWERS		111 RIVER BIRCH DR		SAUSBURY	NC	28146-7438
403 E 011	MOZOLAK STEVEN J & WE	MOZOLAK GENEVIAS	107 RIVER BIRCH DR		SAUSBURY	NC	28146
403€012	DETGEN HELEN I HEIRS	% DA WN DETGEN	316 GARNER DR		SAUSBURY	NC	28146-6322
403 0010000001	SPENCER LANE CONSTRUCTION LLC		630 W RIDGE RD		SAUSBURY	NC	28147
403A 005	MATTHEWS CONNIE GUDGER		1080 BARRINGER ST		SAUSBURY	NC	28146-8333
403 E 009	INGRAM CARDLI		115 RIVER BIRCH DR		SAUSBURY	NC	28146
403 E 012	EVA NS KATHARINA M TRUSTEE		103 RIVER BIRCH DR		SAUSBURY	NC	28146 7438
403E 012	SVELCAR FRANK R		102 RIVER BIRCH DR		SAUSBURY	NC	28146 /4.38
403F002		CHAPMAN JULIA C				NC	28146
	ALC: INCOMENDATI ALTI	CHAP WAN JULIA C	204 GARNER DR		SAUSBURY		
403F003	REDWINE GAYNELL WALLER		208 GARNER DR		SAUSBURY	NC	28146
403F004	TARN OWSK Y P HYLLIS S		212 GARNER DR		SAUSBURY	NC	28146
403F005	CHARLES PATMON HOLDING		216 GARNER DR		SAUSBURY	NC	28146 6326
403F010	HOR NER JO AN T		308 GARNER DR		SAUSBURY	NC	28146
403F011	GULLETT WILLIAM L & WF	GULLET FAYEH	312 GARNER DR		SAUSBURY	NC	28146 6322
403F038	RUMSEY CARY PAUL		407 GARNER DR		SAUSBURY	NC	28146
403F039	MILLS KEN NETH C & W F	MILLS EUZABETHA	403 GARNER DR		SAUSBURY	NC	28146 6327
403F044	PARKER EUZABETH M		219 GARNER DR		SAUSBURY	NC	28146-6326
403F045	BRO WN HOW ARD WESLEY JR		PO BOX 132		GRANITE QUARRY	NC	28072
403F046	GABLES AT KEPLEY FAR MS	PROPERTY OWNERS ASSOCIATION	PO BOX 2647		SAUSBURY	NC	28145
403/013	MARES CHARLENE M		405 DRAKELN		SAUSBURY	NC	28146
403/019	OUELLETTE GILLES L &W F	OUELLETTE MAUREEN E	405 SPRING ARBOR AV		SAUSBURY	NC	28146-0000
4031020	KERR ALAN D & W F	KERR MARYANN D	401 SPRING ARBOR AVE		SAUSBURY	NC	28146
403/021	YARBROUGH TO NY WILLIA M & W.F	YARBROUGH GAIL F	309 SPRING ARBOR AVE		SAUSBURY	NC	28146
403/022	WATSON JENNIEBRADSHAW		305 SPRING ARBOR AV		SAUSBURY	NC	28146
403K001	CHAMBERS ROY K & W F	CHAMBERS BETTINA C	499 PEPPERSTONE DR		SAUSBURY	NC	28146
403K002	RIDGE MICHAEL T & WF	RIDGE GERALDINET	495 PEPPERSTONE DR		SAUSBURY	NC	28146



Salisbury City Council Statement of Consistency & Zoning Recommendation

Project Title: G-09-03 Gables at Kepley Farms Ph 6 **Petitioner(s):** Spencer Lane Construction, LLC Spencer & Janie Lane **Owner(s): Representative(s) or Developer(s)** Spencer & Janie Lane, Owners Fred Bowers, Bowers Consulting **Tax Map - Parcel(s):** 403 192 Size / Scope: Approximately 4.04 acres Location: Parcel is located off of the 2000 Block of Faith Road adjacent to the Gables at Kepley Farms Ph 1-5

Request to reinstate Phase 6 of The Gables of Kepley Farms for (10) single family lots originally part of the previously approved master plan.

STATEMENT OF CONSISTENCY & RECOMMENDATION:

The Salisbury City Council held a public hearing and reviewed the petition on April 5, 2022. The Council finds that the petition of the aforementioned parcel is CONSISTENT with the Salisbury Vision 2020 Comprehensive Plan, is reasonable, and in the public interest due to consistency with:

Policy N-5: New infill development shall be architecturally computable with existing structures, landscape features, and the streetscape within its vicinity. Efforts by neighborhood associates to establish their own standards for development compatibility shall be encouraged.

Salisbury City Council Agenda Item Request Form



Please Select Submission Category: Dublic Council Manager Staff

Requested Council Meeting Date: April 5, 2022

Name of Group(s) or Individual(s) Making Request: Community Planning Services

Name of Presenter(s): Hannah Jacobson, Planning Director

Requested Agenda Item: Council to consider a request from The Bogle Firm on behalf of Lloyd Nickerson for a Downtown Revitalization Incentive Grant of up to \$70,000.00 to assist with a building rehabilitation and residential production project located at 106 West Innes Street ("Apartment Upfit").

Description of Requested Agenda Item:

This incentive grant is requested to assist in the production of two (2) new apartments. The apartments are above a restaurant/retail space, but the upfit of the ground floor in not included as part of the grant application. The project will replace the current office/storage uses with two new residential units. Work on the building's roof and rear façade have already been completed. The total capital investment for upfitting the residential units is estimated at \$239,000 which includes the apartment upfit (i.e. framing, flooring, windows), and updating building systems.

The applicant is requesting a total Downtown Revitalization Incentive of \$70,000. The Review Committee assessed the application against the adopted scoring rubrics and in relationship to a projected overall incentive budget. The Review Committee felt the project met the objectives of the grant program, and recommends an award of \$18,500.

In reviewing this grant application, the Review Committee particularly noted the following benefits:

- The project is located at an intersection with high visibility and access to the Bell Tower Green Park;
- Additional points would have been recommended for the upfit and activation of the ground floor restaurant space.
- Financing for smaller scale projects like this can be more challenging because the net operating income is lower. The Review Committee wanted to keep encouraging smaller scale redevelopment projects.

Attachments: Xes No

Attachment A: Staff Report and Review Committee Scoring Matrix Attachment B: Staff Presentation Attachment C: Grant Application submitted by The Bogle Firm on behalf of Lloyd Nickerson

Fiscal Note: (If fiscal note requires approval by finance department because item exceeds \$100,000 or is related to grant funds, please fill out signature blocks for finance at bottom of form and provide supporting documents)

Action Requested of Council for Agenda Item:

Applicant's Request:

<u>Approve</u> a Downtown Revitalization Incentive Grant of up to <u>\$70,000.00</u> to assist with a building rehabilitation and residential production project located at 106 West Innes Street ("Apartment Upfit").

-OR-

Review Committee's Recommendation:

<u>Approve</u> a Downtown Revitalization Incentive Grant of up to <u>\$18,500.00</u> to assist with a building rehabilitation and residential production project located at 106 West Innes Street ("Apartment Upfit").

Contact Information for Group or Individual: Hannah Jacobson, Community Planning Services, (704) 638-5230, <u>hannah.jacobson@salisburync.gov</u>.

Consent Agenda (item requires no discussion and will be voted on by Council or removed from the consent agenda to the regular agenda)

Regular Agenda (item to be discussed and possibly voted on by Council)

FINANCE DEPARTMENT INFORMATION:

Finance Manager Signature

Department Head Signature

Budget Manager Signature

Approved

****All agenda items must be submitted at least 7 days before the requested Council meeting date***

For Use in Clerk's Office Only

Declined

Reason:



Rehabilitation & Residential Production Project at 106 West Innes Street

Overview: Downtown Salisbury Revitalization Incentives Program

The Downtown Salisbury Revitalization Incentives Program ("Downtown Incentives Program") was established by City Council in 2014 and revised in 2021 to promote economic growth within the Downtown Municipal District. It offers prospective developers a maximum grant package of \$175,000.00 in support of new construction and historic rehabilitation projects, with an emphasis on those that create new residential opportunities.

The Downtown Incentives Program is a package of four (3) grants, any or all of which may be utilized by a developer depending on the nature and scope of the project for which assistance is being requested:

- I. The **Building Renovation Incentive Grant** applies to projects that make permanent improvements to older, primarily historic properties and which promote their stabilization, preservation, and reuse. It covers 25% of eligible costs (up to \$50,000) to renovations and improvements, including improvements to the building shell, façade, and systems.
- II. The **Residential Creation Incentive Grant** applies to projects that make permanent improvements which promote the stabilization, preservation, and/or development of new residences, or renovations to existing, abandoned units that have been unoccupied for more than five (10) years. It offers \$10,000 per residential unit created or upgraded for projects that spend \$75 per gross sq. ft. to upfit residential space.
- III. The **Fire Suppression Incentive Grant** assists with the installation or expansion of back-alley fire lines capable of serving multiple buildings or, in the case of existing access to fire line, installation of a building sprinkler system. It covers 50% of fire line cost or \$2 per sq. ft. of sprinkler system installation (up to \$25,000).

Rehabilitation & Residential Production Project at 106 West Innes Street

Grant Request & Project Description

<u>The Bogle Firm on behalf of Lloyd Nickerson</u> is requesting up to \$70,000.00 through the Downtown Incentives Program to assist with a rehabilitation and residential production project at <u>106 West Innes Street</u> ("Apartment Upfit"). The incentive grant is requested to assist in the production of two (2) new apartments. It would generate a projected <u>\$17,198</u> in city tax revenue and a projected MSD tax revenue of <u>\$4,206</u> over 10 years.

Grant Request Itemization

Total Request [†]	70,000.00
Building Renovation Incentive Grant	50,000.00
Residential Creation Incentive Grant	20,000.00
Fire Suppression Incentive Grant	NA

Review Committee Recommendation and Grant Scoring Rubric

On February 23, 2022 the DRI Review Committee assessed the request and scored the project against the rubrics adopted in the grant guidelines. *The Review Committee recommends a grant award of \$18,500*.

Building Rehabilitation				
Impact/Visibility	Possible Points	Awarded Points	Notes	
Primary entrance on 100 N. Main, 100 S. Main, 100 East Innes, 100 West Innes	5	5	Located in the 100 block of West	
Primary entrance on 200 N. Main, 200 S. Main, 200 East Innes, 200 West Innes	3		Innes; adjacent to Plaza	
Historic Status	Possible Points	Awarded Points	Notes	
Designated Local Historic Landmark	10		Historic status is unverified	
Individually listed on the National Register of Historic Places	5		ristorie status is unvermed	

District	Possible	Awarded		
Fire Protection	Points	Points	Notes	
Projects that commit to expanding the back-alley fire loop system	5 x the # of buildings that could be served by the extension		No plans to install sprinkler sys	
Buildings that commit to installing new sprinkler system	5			
Street Level Activation	Possible Points	Awarded Points	Notes	
Restaurant spaces created/substantially rehabilitated	5 per		Applicant opted not to include in th application the upfit of restaurant sp	
Retail or entertainment spaces created or substantially rehabilitated	1 per		on the ground floor	
Publicly Visible Art	Possible Points	Awarded Points	Notes	
Sculptures, murals or other permanent and visible art installations	3 per element		No public art planned	
Green Building	Possible Points	Awarded Points	Notes	
Green building element installed (examples: solar panels, white roof, green roof, cisterns)	3 per element		White roof already exists; not a part the scope of this work	
Grant to Investment Ratio	Possible Points	Awarded Points	Notes	
Between .20 to .24	1	1		
Between .15 to .19	2			
Between .10 to .14	3		0.000	
Between .05 to .09	4		0.209	
Between .01 to .04	5			
Less than .01	6			
Building Rehabilitation Total		6		
esidential Creation				
# of Units	Possible Points	Awarded Points	Notes	
Upper story units	2 per	4	Two upper story	
Ground floor units	1 per		r wo upper story	
Affordability	Possible Points	Awarded Points	Notes	
Units of housing offered at a rent affordable to a household earning 80% of the Area Median Income or less for an 8- year period	10 per		No committed affordable units	
Fire Protection	Possible Points	Awarded Points	Notes	
Projects that commit to expanding the back-alley fire loop system	5x the # of buildings that could be served by the extension		No plans to install sprinkler syster	
Buildings that commit to installing new sprinkler system	5			
Residential Creation Total		4		
		-		

	Eco	onomic	e Impact	Analysis:	Historic 1	Rehabilita	tion & R	esidential	Producti	on Projec	t at 106 V	Vest Innes	s Street	
Subject Property									Pro	jected Out	tcomes			
Add	ress	106 Wes	t Innes											
Histor Classificatio		Downtov Historic	wn Local District	11	1	2								
Year Built		Early 20	th Century	120						partments wincity of down		l building sy	stems, incre	asing the
Tax Parcel ID 010247		0102472		17-		2								
Market/Asse V	ssed alue	\$128,464 (2021)	4		24									
	<u> </u>					Model of C	City Revenue	: 10-Year Ho	orizon *					
	Fisc	al Year	FY 22-23 (construct ion)	FY 23-24	FY 24-25	FY 25-26	FY 26-27	FY 27-28	FY 28-29	FY 29-30	FY 30-31	FY 31-32	FY 32-33	10 Year Sum
Total Capital Investment	\$ 2	239,000	\$ -	\$ 239,000	\$ 239,000	\$ 239,000	\$ 239,000	\$ 239,000	\$ 239,000	\$ 239,000	\$ 239,000	\$ 239,000	\$ 239,000	
City Tax Rate	().7196%	0.7196%	0.7196%	0.7196%	0.7196%	0.7196%	0.7196%	0.7196%	0.7196%	0.7196%	0.7196%	0.7196%	
MSD Tax Rate	0.	00176%	0.17600%	0.17600%	0.17600%	0.17600%	0.17600%	0.17600%	0.17600%	0.17600%	0.17600%	0.17600%	0.17600%	
City Tax Revenue	Local Taxab Capita Inves times Tax R	ole al tment City	\$ -	\$ 1,719.84	\$ 1,719.84	\$ 1,719.84	\$ 1,719.84	\$ 1,719.84	\$ 1,719.84	\$ 1,719.84	\$ 1,719.84	\$ 1,719.84	\$ 1,719.84	\$ 17,198.44
MSD Revenue * Tax rates sub	Local Taxab Inves times Tax R	ole tment MSD ate	\$ -	\$ 420.64	\$ 420.64	\$ 420.64	\$ 420.64	\$ 420.64	\$ 420.64	\$ 420.64	\$ 420.64	\$ 420.64	\$ 420.64	\$ 4,206.40

Application for assistance through the **Downtown Revitalization Incentives Program:**

Apartment Upfit

106 West Innes Street



City of Salisbury Community Planning Services

Project Summary

- The Bogle Firm on behalf of property owner Lloyd Nickerson with Starburst Properties is requesting up to \$70,000 to assist with the up-fit of 2 residential apartments at 106 W Innes Street.
 - Building Rehabilitation \$50,000
 - Residential Creation \$20,000
- Scope: full interior renovation of the second floor including hazardous material abatement, new walls, new plumbing (including fixtures), new electrical (including fixtures), new HVAC ductwork, new finishes and new case work.
- Exterior work will include new windows at the rear and limited roof work.
- Up-fit of the downtown stairs restaurant space is NOT included.



Subject Property Map: 106 W Innes Street


106 W Innes	Address
Downtown Local Historic District – Unclassified	Historic Classification
Early 20 th Century	Year Built
0102472	Tax Parcel ID
\$128,464	Assessed Value








APARTMENT UPFIT – 106 W INNES STREET














Existing Front Office







Existing Rear Office





0

Review and Recommendation

Total Capital Investment	\$239,238
City Tax Revenue (est. 10 Year Sum)	\$17,198
MSD Tax Revenue (est. 10 Year Sum)	\$4,206
Total Project Score	10
Applicant's Incentive Request	\$70,000
Review Committee Recommendation	\$18,500

Review Committee Comments:

- The project is located at an intersection with high visibility and access to the Bell Tower Green Park;
- Additional points would have been recommended for the activation of the ground floor restaurant space.
- The Review Committee wanted to keep encouraging smaller scale redevelopment projects.





City of Salisbury Community Planning 132 North Main Street Salisbury, NC 28144 Ph. 704.638.5330 salisburync.gov/grants

~ ~ ~ ~ ~ ~

Downtown Revitalization Incentive (DRI) Grant Application

The Downtown Revitalization Incentive (DRI) Grant Program was established by the Salisbury City Council to promote economic growth within the Downtown Municipal Service District. The incentives are designed to promote both new development and historic rehabilitation, with an emphasis on those projects that create new residential opportunities.

TO SUBMIT: Submittal packages should be emailed directly to <u>Hannah.Jacobson@salisburync.gov</u>. Use of file share system may be required if attachment size is over 10 mb.

DATE SUBMITTED: Jan 25, 2022	
PROPERTY INFORMATION	
Project Name: Apartment Upfit	
Address: 106 W Innes St	Current Use: Offices (Currently vacant)
Rowan County Parcel ID: 0102472	Municipal Service District (Y/N): Yes
APPLICANT	
Name: Pete Bogle / Elizabeth Trick	
Email: elizabeth@boglefirm.com	Telephone: 704-638-2015
Address: Bogle Firm Architecture 110 N Main S	t, Salisbury NC
OWNER (IF DIFFERENT FROM APPLICANT)	
Name: Lloyd Nickerson / Starburst Properties	
Email: lloydenick@gmail.com	Telephone: 864-350-0749
Address: PO Box 282 Spencer NC 28159	
GENERAL APPLICATION CHECKLIST	
Grant application form	
Copy of Pre-Application Worksheet	
Written description of construction or rehabilitation work to be	performed, including the proposed uses
Photographs depicting the current condition of the building or	site
Narrative addressing each of the criteria in the Scoring Rubric	S
Statement on project feasibility, including expected developm	ent timeline
Schematic plans including floor plan indicating gross sq. ft. of system, if applicable	residential space and sq. ft. of area protected by fire sprinkler
Itemized estimates of project costs prepared by licensed cont	ractors or design professionals
Proof of ownership, or if sale is pending, Contract for Sale to	applicant or Option to Purchase
Proof of endorsement by legal owner, if the applicant is not the	e owner

GRANT REQUEST:

	Building Rehabilitation Incentive Grant
	Calculation: covers 25% of eligible costs (up to \$50,000) for building renovations and improvements, including improvements to building shell, façade, and systems.
Projec	entrance. Innes St Apartment will be a 1Bedrm/1 Bath with office. Rear apartment will be a Studio/1 Bath with separate office. The total cost of upfit is \$207,788.00
GRAN	T ESTIMATES (CONTINUED):
Projec	Residential Creation Incentive Grant
Projec	Fire Suppression Incentive Grant Request: \$ Calculation: covers 50% of fire line cost (up to \$25,000). St Notes:
	TURE
laws of	fy that all information provided in this application is accurate and that all work will be performed to meet the program guidelines, the the State of North Carolina, the standards of the Salisbury Land Development Ordinance, and the Salisbury Historic Design nes (if applicable). Submission of this application does not constitute award of a grant or issuance of a permit.
	stand that DRI grants must be requested and approved by the Salisbury City Council prior to the start of the project. Application is uarantee that an award will be made.
Applic	cant: Date: Jan 25, 2022

PARID: 0102472 STARBURST PROPERTIES

Ownership History

Tax Year	Owner	Address
2022 6064823	STARBURST PROPERTIES % LINDA NICKERSON	PO BOX 282 SPENCER NC 28159
2021 6064823	STARBURST PROPERTIES % LINDA NICKERSON	PO BOX 282 SPENCER NC 28159
2020 6064823	STARBURST PROPERTIES % LINDA NICKERSON	PO BOX 282 SPENCER NC 28159
2019 6064823	STARBURST PROPERTIES % LINDA NICKERSON	PO BOX 282 SPENCER NC 28159
2018 6064823	STARBURST PROPERTIES % LINDA NICKERSON	PO BOX 282 SPENCER NC 28159
2017 6064823	STARBURST PROPERTIES % LINDA NICKERSON	PO BOX 282 SPENCER NC 28159
2016 6064823	STARBURST PROPERTIES % LINDA NICKERSON	PO BOX 282 SPENCER NC 28159
2015 6064823	STARBURST PROPERTIES % LINDA NICKERSON	PO BOX 282 SPENCER NC 28159
2014 6064823	STARBURST PROPERTIES % LINDA NICKERSON	PO BOX 282 SPENCER NC 28159
2013 6064823	STARBURST PROPERTIES % LINDA NICKERSON	PO BOX 282 SPENCER NC 28159
2012 6064823	STARBURST PROPERTIES % LINDA NICKERSON	PO BOX 282 SPENCER NC 28159
2011 6064823	STARBURST PROPERTIES % LINDA NICKERSON	PO BOX 282 SPENCER NC 28159

Nickerson DRI Grant Application

Narrative Description of Construction

Existing second floor (1794 SF) business occupancy to be upfitted to two residential apartments. Each apartment will have their own private entrances. The Innes St apartment will use the existing stairs. The rear apartment has a new stairs and entry door. This is a full interior renovation which includes hazardous material abatement, new walls, new plumbing including all new plumbing fixtures, new electrical including all new light fixtures, new HVAC ductwork, new finishes, and new casework. Exterior work will include new windows at rear and limited roof work.

Photographs:

Rear private offices:



Front Open Office:



Scoring Rubric

SCORING CRITERIA	POINTS
Impact and Visibility	The second
Primary entrance on 100 N. Main, 100 S. Main, 100 East Innes, 100 West Innes	5
Primary entrance on 200 North Main, 200 South Main, and 200 East Innes	3
Historic Status	
Designated Local Historic Landmark	10
Individually listed on the National Register of Historic Places	5
Identified as Contributing to a National Register Historic District	3
Fire Protection	
Projects that commit to expanding the back-alley fire loop system	5 x the # of buildings that could be served by the extension
Buildings that commit to installing new sprinkler system	5
Street Level Activation	1
Restaurant spaces created/substantially rehabilitated	5 per
Retail or entertainment spaces created or substantially rehabilitated	1 per
Publicly Visible Art	
Sculptures, murals or other permanent and visible art installations	3 per installation
Green Building	
Green building element installed (examples: solar panels, white roof, green roof, cisterns)	3 per element
Grant to investment Ratio (maximum eligible grant/total investment)	
Between .20 to .24	1
Between .15 to .19	2
Between .10 to .14	3
Between .05 to .09	4
Between .01 to .04	5
Less than .01	6

Primary entrance at 100 block of W Innes ST

N/A

N/A

Permitted work for ground floor restaurant – not part of this application

N/A

White Roof

.20 to .25 grant to investment ratio

SCORING CRITERIA	POINTS
# of units	~
Upper story units	2 per
Ground floor units	1 per
Altordability	
Units of housing offered at a rent affordable to a household earning 80% of the Area Median income or less for an 8-year period 1.2	10 per
Fire Protection	
Projects that commit to expanding the back-alley fire loop system	5 x the # of buildings that could be served by the extension
Buildings that commit to installing new sprinkler system	5

Two upper story units

TBD

N/A

Project Feasibility

We have approval from Zoning, HPC and from Rowan County Plan Review. The project is slated to begin in Feb 2022. Estimated construction duration is 5 months.



December 21, 2021

PROPOSAL

106 W. Innes - Starbust Properties - Apartment Renos

Lloyd Nickerson 106 W. Innes St. Salisbury, NC 28144

Central Piedmont Builders is pleased to offer the following proposal to renovate your two apartments. Our quoted price of **\$239,283.00** includes all applicable taxes and insurance and is valid for 30 days. Price quotes may be extended if approved in writing by CP Builders.

Please see the attached Estimate. All work will be completed in a professional manner according to standard practices. Any alteration or deviation from the attached quote could incur additional costs and must be documented and approved before the additional work will proceed. If you have any questions after reviewing, please feel free to contact us.

If you are satisfied with this quote, we will send a more detailed contract/agreement that must be signed before work can begin. We will also have additional follow up meetings/calls to discuss more details of your project.

Once again, thank you for contacting Central Piedmont Builders for your project needs.

2 Bedroom Apartment

· · · · · · · · · · · · · · · · · · ·		<i> </i>
Unit A Tasks		\$115,390.00
Demo Work	1 each	\$825.00
Plumbing fixtures and water heater	1 each	\$4,125.00
Plumbing labor	1 each	\$6,215.00
Glass shower door and mirrors	1 each	\$1,980.00
HVAC Spiral metal ducts/gas piping (HVAC unit not included)	1 each	\$7,700.00
Electrical Fixtures	1 each	\$2,420.00
Electrical Labor	1 each	\$25,355.00
Appliance installation	1 each	\$550.00
Drywall install and finish labor & mat	1 each	\$5,500.00
Painting	1 each	\$4,950.00
Flooring (repair/patching included)	800 s.f.	\$5,720.00
Tile material	1 each	\$1,100.00
Tile labor	1 each	\$9,900.00
Framing	1 each	\$9,350.00
Insulation	1 each	\$1,650.00
Cabinetry and installation	1 each	\$7,700.00
Countertops/vanity tops	1 each	\$3,300.00
Interior trim and doors	1 each	\$5,500.00
Metal tin ceiling	1 each	\$3,300.00
Misc. repairs	1 each	\$3,300.00
New roof hatch	1 each	\$2,200.00
Roof repair work	1 each	\$1,650.00
Trash and clean up	1 each	\$1,100.00

Unit B Tasks

\$119,460.00

\$234,850.00

Fuel Incomence Menoment	1	A2 200 00
Line Items		\$4,433
New Wood-clad Windows	3 each	\$4,950.00
Trash and clean up	1 each	\$1,100.00
Misc. repairs	1 each	\$3,300.00
Stairwell work trim work	1 each	\$6,600.00
Interior trim and doors	1 each	\$5,500.00
Countertops/Vanity tops	1 each	\$3,300.00
Cabinetry and installation	1 each	\$7,700.00
Insulation	1 each	\$1,320.00
Framing	1 each	\$9,350.00
Tile Labor	1 each	\$9,900.00
Tile material	1 each	\$1,100.00
Flooring (repair/patching included)	800 s.f.	\$5,720.00
Painting	1 each	\$4,950.00
Drywall install and finish labor & mat	1 each	\$5,500.00
Appliance Installation	1 each	\$550.00
Electrical - Labor	1 each	\$25,355.00
Electrical Fixtures	1 each	\$2,420.00
HVAC Spiral metal ducts/Gas piping (HVAC unit not included)	1 each	\$7,700.00
Glass shower doors and mirrors	1 each	\$1,980.00
Plumbing Labor	1 each	\$6,215.00
Plumbing fixtures & water heater	1 each	\$4,125.00

Fuel, Insurance, Management	1 each	\$3,300.00
Portable Toilets	4 each	\$308.00
Cleaning apartments and windows	1 each	\$825.00

Base Price

\$239,283.00

Electrical Notes:

- Bath Exhaust Fans are included in this Quote.
- Allow use of NMB Cable through the entire project.

• There is no budget in this Quote for Audio, Network, CATV, Fire cabling, or other LV wiring. There is none shown on the Electrical Plans.

• Plans show relocating and using existing panels. Allow SQDHOM Panels in Apartments for SQDQO Panels shown on plans. Installing new 125A MLO SQDHOM panels in each Apartment in relocated area is included in this Quote. Installing code required AFCI/GFCI breakers are included in this Quote.

• Quoted using existing Panel feeders. Existing Panel feeders are too small based on the calculated loads listed on the plans. Quoted as making engineering adjustments to get calculated loads to 100A or below. No budget for new panel feeders in this Quote.

• Light fixtures as listed in lighting schedule are included in this Quote, subject to approval. Light fixtures and Ceiling Fans not listed in lighting schedule (shown on plans as junction boxes) are NOT included in this Quote. No budget is included for Light Fixtures not listed in lighting schedule or shown as Junction Boxes.

• Temporary GFCI Receptacles utilizing existing wiring for construction.

Finish Options:

Bathrooms:

-Using fiberglass shower wall units would deduct \$5000 from each apartment's tile costs

-Installing shower rods/curtains would deduct \$1,300 from each apartment's "Glass shower door and mirrors" cost

Signatures

Client: Lloyd Nickerson

Date



City of Salisbury Community Planning 132 North Main Street Salisbury, NC 28144 Ph. 704.638.5324 salisburync.gov/grants

Downtown Revitalization Incentive (DRI) Pre-Application Worksheet

The Downtown Revitalization Incentive (DRI) Grant Program was established by the Salisbury City Council to promote economic growth within the Downtown Municipal Service District. The incentives are designed to promote both new development and historic rehabilitation, with an emphasis on those projects that create new residential opportunities.

PROPERTY INFORMATION			
Project Name: Apartment Upfit			
Address: 106 W Innes St, Salis	sbury NC	Current Use: B (C	Currently vacant)
Rowan County Parcel ID: 0102472		Municipal Service Dis	strict (Y/N): Y
APPLICANT/DEVELOPER			
Name: Pete Bogle / Elizabeth	Trick Bogle	Firm Architectı	ure
Email: elizabeth@boglefirm.c	om	Telephone: 704-	638-2015
Address: 110 N Main St, Salis	sbury NC		
OWNER (IF DIFFERENT FROM APPLICAN	ЧТ)		
Name: Lloyd Nickerson / Starb	ourst Propoties		
Email: Iloydenick@gmail.com		Telephone:864-3	50-0749
Address: PO Box 282, Spence	r NC 28159		
PROJECT SCOPE			
Apartment upfit at second f	loor. Result wil	l be two apartr	ments with their own entry.
EXPECTED TIMELINE			
Construction start will be F	<u>eb 8, 2022. Co</u>	nstruction dura	ation will be 5 months
ESTIMATED TOTAL PROJECT COSTS			
^{\$} 239,283.00			
OTHER INCENTIVES/GRANTS (please inc	licate if you are pursi	ng any of the followi	ng)
Historic Tax Credits	Local Landmark	Status	NC Commerce Building Reuse
MSD/Innes Street Grant		using Tax Credit	Other:

GRANT ESTIMATES:

🛛 Buildir	ng Rehabilitation Incentive Grant
to buildi	tion: covers 25% of eligible costs (up to \$50,000) for building renovations and improvements, including improvements ing shell, façade, and systems. Price for plumbing, electrical, mechanical, new windows, roof work, interior
Project Notes:	
	walls, doors, trim, and flooring which totals \$207,788.00
🛛 Reside	ential Production Rehabilitation Incentive GrantEst. Request: \$ <u>20,000.00</u>
	tion: \$10,000 per residential unit being created or upgraded for projects that spend \$75 per gross ft ² of res. space. The cost for residential units is \$240/SF
FIOJECT NOTES.	
🔲 Fire Su	uppression Incentive Grant
Calcula	tion: covers 50% of fire line cost (up to \$25,000).
Project Notes:	
. <u></u>	
I have received a	copy of the grant guidelines, and the application process has been explained to me.
l understand that City of Salisbury.	the information on this form is an estimate of grant eligibility and does not constitute a commitment on the part of the Incentive grants must be requested and approved by City Council PRIOR to the start of the project
0	
Owner/Applica	nt: City Representative:

Salisbury City Council Agenda Item Request Form



Please Select Submission Category: 🗌 Public 🗌 Council 🗌 Manager 🖾 Staff

Requested Council Meeting Date: April 5, 2022

Name of Group(s) or Individual(s) Making Request: Community Planning Services

Name of Presenter(s): Hannah Jacobson, Planning Director

Requested Agenda Item: Council to consider a request from Josh Barnhardt for a Downtown Revitalization Incentive Grant of up to \$150,000.00 to assist with a building rehabilitation and residential production project located at 121 West Council Street ("The Salisbury").

Description of Requested Agenda Item:

This incentive grant is requested to assist in the production of twelve (12) new apartments, climate controlled storage and limited office space. The basement will serve as climate controlled storage and leased space for Verizon Wireless; the remainder of the three-story building is being converted from office spaces to residential apartments. Initial phases of construction have already commenced. The total capital investment is estimated at \$2,900,000 which includes cost of restoration of historic features, and updating building systems including electrical, plumbing, and HVAC.

The applicant has separately sought Historic Tax Credits and has secured a Salisbury Paul Bruhn Grant for historic preservation in the amount of \$150,000.

The applicant is requesting a total Downtown Revitalization Incentive of \$150,000. The Review Committee assessed the application against the adopted scoring rubrics and in relationship to a projected overall incentive budget. The Review Committee felt the project met the objectives of the grant program, and recommends an award of \$62,000.

In reviewing this grant application, the Review Committee particularly noted the following benefits:

- The exterior of building retains a high degree of historic integrity which will be thoughtfully preserved; it is the only Art Deco building in downtown Salisbury.
- The project is the largest residential project in downtown Salisbury in decades, and will create twelve (12) new residential living opportunities. The presence of an elevator in the building will make these units accessible to a wider demographic.

Attachments: Xes No

Attachment A: Staff Report and Review Committee Scoring Matrix Attachment B: Staff Presentation Attachment C: Grant Application submitted by Josh Barnhardt

Fiscal Note: (If fiscal note requires approval by finance department because item exceeds \$100,000 or is related to grant funds, please fill out signature blocks for finance at bottom of form and provide supporting documents)

Action Requested of Council for Agenda Item:

Applicant's Request:

<u>Approve</u> a Downtown Revitalization Incentive Grant of up to <u>\$150,000.00</u> to assist with a building rehabilitation and residential production project located at 121 West Council Street ("The Salisbury").

-OR-

Review Committee's Recommendation:

<u>Approve</u> a Downtown Revitalization Incentive Grant of up to <u>\$62,000.00</u> to assist with a building rehabilitation and residential production project located at 121 West Council Street ("The Salisbury").

Contact Information for Group or Individual: Hannah Jacobson, Community Planning Services, (704) 638-5230, <u>hannah.jacobson@salisburync.gov</u>.

Consent Agenda (item requires no discussion and will be voted on by Council or removed from the consent agenda to the regular agenda)

Regular Agenda (item to be discussed and possibly voted on by Council)

FINANCE DEPARTMENT INFORMATION:

Finance Manager Signature

Department Head Signature

Budget Manager Signature

****All agenda items must be submitted at least 7 days before the requested Council meeting date***

For Use in Clerk's Office Only

Approved

Declined

Reason:



Historic Rehabilitation & Residential Production Project at 121 West Council Street

Overview: Downtown Salisbury Revitalization Incentives Program

The Downtown Salisbury Revitalization Incentives Program ("Downtown Incentives Program") was established by City Council in 2014 and revised in 2021 to promote economic growth within the Downtown Municipal District. It offers prospective developers a maximum grant package of \$175,000.00 in support of new construction and historic rehabilitation projects, with an emphasis on those that create new residential opportunities.

The Downtown Incentives Program is a package of four (3) grants, any or all of which may be utilized by a developer depending on the nature and scope of the project for which assistance is being requested:

- I. The **Building Renovation Incentive Grant** applies to projects that make permanent improvements to older, primarily historic properties and which promote their stabilization, preservation, and reuse. It covers 25% of eligible costs (up to \$50,000) to renovations and improvements, including improvements to the building shell, façade, and systems.
- II. The **Residential Creation Incentive Grant** applies to projects that make permanent improvements which promote the stabilization, preservation, and/or development of new residences, or renovations to existing, abandoned units that have been unoccupied for more than five (10) years. It offers \$10,000 per residential unit created or upgraded for projects that spend \$75 per gross sq. ft. to upfit residential space.
- III. The **Fire Suppression Incentive Grant** assists with the installation or expansion of back-alley fire lines capable of serving multiple buildings or, in the case of existing access to fire line, installation of a building sprinkler system. It covers 50% of fire line cost or \$2 per sq. ft. of sprinkler system installation (up to \$25,000).

Historic Rehabilitation & Residential Production Project at 121 West Council Street

Grant Request & Project Description

<u>Josh Barnhardt</u> is requesting up to <u>\$150,000.00</u> through the Downtown Incentives Program to assist with a historic rehabilitation and residential production project at <u>121 West Council Street</u> ("The Salisbury"). The incentive grant is requested to assist in the production of twelve (12) new apartments, climate controlled storage and limited office. It would generate a projected <u>\$208,684</u> in city tax revenue and a projected MSD tax revenue of <u>\$51,040</u> over 10 years.

Grant Request Itemization

Total Request [†]	150,000.00
Building Renovation Incentive Grant	50,000.00
Residential Creation Incentive Grant	100,000.00
Fire Suppression Incentive Grant	NA

Review Committee Recommendation and Grant Scoring Rubric

On February 23, 2022 the DRI Review Committee assessed the request and scored the project against the rubrics adopted in the grant guidelines. *The Review Committee recommends a grant award of \$62,000.*

Building Rehabilitation					
Impact/Visibility	Possible Points	Awarded Points	Notes		
Primary entrance on 100 N. Main, 100 S. Main, 100 East Innes, 100 West Innes	5		Located on West Council		
Primary entrance on 200 N. Main, 200 S. Main, 200 East Innes, 200 West Innes	3		Located on west Council		
Historic Status	Possible Points	Awarded Points	Notes		
Designated Local Historic Landmark	10		Contributing Historia Descurse		
Individually listed on the National Register of Historic Places	5		Contributing Historic Resource		

District	3 Possible	3 Awarded				
Fire Protection	Points	Points	Notes			
Projects that commit to expanding the back-alley fire loop system			No plans to install sprinkler			
Buildings that commit to installing new sprinkler system	extension 5		-			
Street Level Activation	Possible Points	Awarded Points	Notes			
Restaurant spaces created/substantially rehabilitated	5 per		Crown d floor is planned residenti			
Retail or entertainment spaces created or substantially rehabilitated	1 per		Ground floor is planned residenti			
Publicly Visible Art	Possible Points	Awarded Points	Notes			
Sculptures, murals or other permanent and visible art installations	3 per element	3	Art Deco mural on stairwell brick v at rear			
Green Building	Possible Points	Awarded Points	Notes			
Green building element installed (examples: solar panels, white roof, green roof, cisterns)	3 per element	3	White roof			
Grant to Investment Ratio	Possible Points	Awarded Points	Notes			
Between .20 to .24	1					
Between .15 to .19						
Between .10 to .14	3					
Between .05 to .09	4		0.017			
Between .01 to .04	5	5				
Less than .01	6		-			
Building Rehabilitation Total		14				
esidential Creation						
# of Units	Possible Points	Awarded Points	Notes			
Upper story units	2 per	16	Eight upper story; four ground floo			
Ground floor units	1 per	4	residential units			
Affordability	Possible Points	Awarded Points	Notes			
Units of housing offered at a rent affordable to a household earning 80% of the Area Median Income or less for an 8- year period	10 per	0	No committed affordable units			
Fire Protection	Possible Points	Awarded Points	Notes			
Projects that commit to expanding the back-alley fire loop system	5x the # of buildings that could be served by the extension		No plans to install sprinkler			
Buildings that commit to installing new sprinkler system	5					
	-	20				
Residential Creation Total		ZU				

Eco	onomic In	npact Ar	nalysis: H	listoric R	ehabilita	tion & R	esidentia	l Produc	tion Proj	ect at 12	1 West C	ouncil St	reet	
Subject Property							Projected Outcomes							
Address	121 West C Street	121 West Council Street						 Twelve (12) new apartments with upgraded building systems, increasing the 						
Historic Classification		Powntown Local listoric District 928					- (Climate cor		-		ve growing	downtown	
Year Built	1928						•]	 population; Preservation of a historically and architecturally significant commercial building; applicant also seeking Historic Tax Credits, which would ensure 						
Tax Parcel ID	0102455	0102455				•]	historic and architectural integrity of building after improvements; andInstallation of green building features including a white roof							
Market/Assessed Value	\$783,943 (2021)					 Installation of public art, such as an Art Deco mural at the rear of the building. 								
					Model o	f City Rever	ue: 10 Yea	r Horizon						
	Fiscal Year	FY 22-23 (construct ion)	FY 23-24	FY 24-25	FY 25-26	FY 26-27	FY 27-28	FY 28-29	FY 29-30	FY 30-31	FY 31-32	FY 32-33	10 Year Sum	
Fotal Capital Investment	\$2,900,000	\$ -	\$2,900,000	\$2,900,000	\$2,900,000	\$2,900,000	\$2,900,000	\$2,900,000	\$2,900,000	\$2,900,000	\$2,900,000	\$2,900,000		1
City Tax Rate	0.7196%	0.7196%	0.7196%	0.7196%	0.7196%	0.7196%	0.7196%	0.7196%	0.7196%	0.7196%	0.7196%	0.7196%		l
MSD Tax Rate	0.00176%	0.17600%	0.17600%	0.17600%	0.17600%	0.17600%	0.17600%	0.17600%	0.17600%	0.17600%	0.17600%	0.17600%		l
City Tax Revenue	Local Taxable Capital Investment times City Tax Rate	\$ -	\$ 20,868.40	\$ 20,868.40	\$20,868.40	\$ 20,868.40	\$ 20,868.40	\$ 20,868.40	\$ 20,868.40	\$ 20,868.40	\$ 20,868.40	\$ 20,868.40	\$ 208,684.00	
MSD Revenue	Local Taxable Investment times MSD Tax Rate	\$ -	\$ 5,104.00	\$ 5,104.00	\$ 5,104.00	\$ 5,104.00	\$ 5,104.00	\$ 5,104.00	\$ 5,104.00	\$ 5,104.00	\$ 5,104.00	\$ 5,104.00	\$ 51,040.00	

Application for assistance through the **Downtown Revitalization Incentives Program:**

The Salisbury – 121 W. Council Street



City of Salisbury Community Planning Services

Project Summary

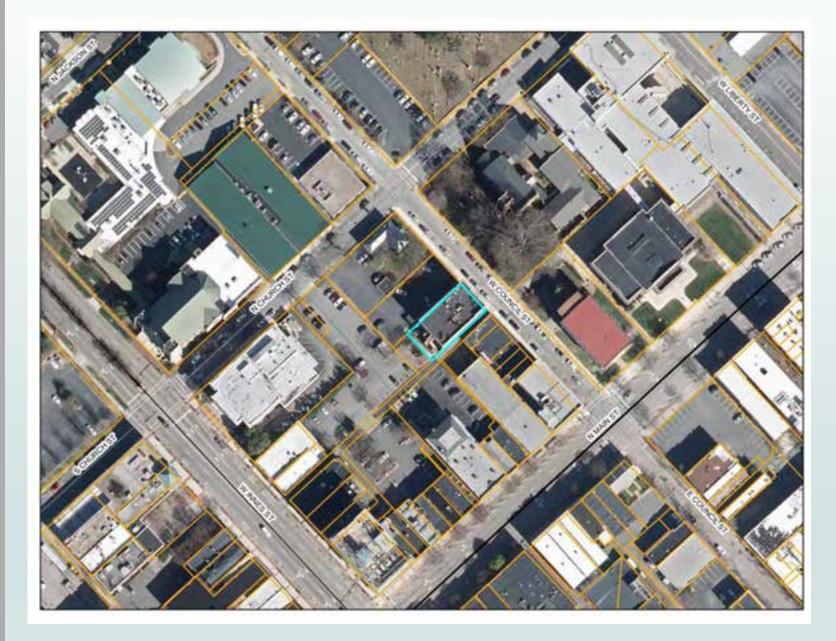
- □ Josh Barnhardt is requesting up to \$150,000 through the Downtown Incentives Program to assist with the rehabilitation and upfit into 12 new residential apartments and climate controlled storage at 121 West Council Street (The Salisbury).
 - \$50,000 Building Rehab
 - □ \$100,000 Residential Creation
- Scope: Complete gut, up-fit of 19,000 square feet with all new electrical, plumbing, HVAC.
- Has been awarded a grant for \$150,000 in federal funds through the City's Paul Bruhn Historic Preservation Grants (similar to the Building Rehab Grants)
- Also been awarded a \$5,000 Innes Street façade grant for cleaning exterior limestone



Subject Property Map: 121 W. Council


Address	121 W. Council Street
Historic Classification	Downtown Local Historic District – Contributing
Year Built	1928
Tax Parcel ID	0102455
Assessed Value	\$783,943








121 WEST COUNCIL STREET (THE SALISBURY)



0



121 WEST COUNCIL STREET (THE SALISBURY)

0

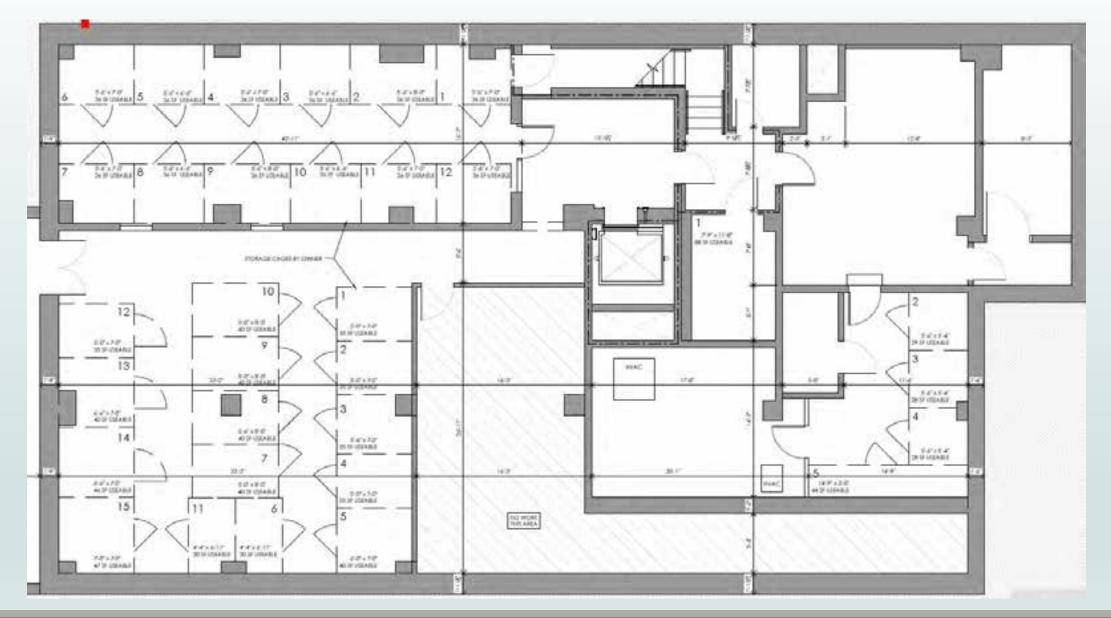
FUTURE FLOORPLANS – 1ST



FUTURE FLOORPLANS – 2ND AND 3RD FLOORS (SAME)



FUTURE FLOORPLANS - BASEMENT



121 WEST COUNCIL STREET (THE SALISBURY)

0

Review and Recommendation

Total Capital Investment	\$2,900,000
City Tax Revenue (est. 10 Year Sum)	\$208,684
MSD Tax Revenue (est. 10 Year Sum)	\$51,040
Total Project Score	34
Applicant's Incentive Request	\$150,000
Review Committee Recommendation	\$62,000

Review Committee Comments:

- The exterior of building retains a high degree of historic integrity which will be thoughtfully preserved; it is the only Art Deco building in downtown Salisbury.
- The project is the largest residential project in downtown Salisbury in decades, and will create twelve (12) new residential living opportunities.
- The presence of an elevator in the building will make these units accessible to a wider demographic.





City of Salisbury Community Planning 132 North Main Street Salisbury, NC 28144 Ph. 704.638.5330 salisburync.gov/grants

Downtown Revitalization Incentive (DRI) Grant Application

The Downtown Revitalization Incentive (DRI) Grant Program was established by the Salisbury City Council to promote economic growth within the Downtown Municipal Service District. The Incentives are designed to promote both new development and historic rehabilitation, with an emphasis on those projects that create new residential opportunities.

TO SUBMIT: Submittal packages should be emailed directly to Hannah.Jacobson@salisburync.gov. Use of file share system may be required if attachment size is over 10 mb.

Current Use:
Municipal Service District (Y/N):
Telephone: 9/9 302 8090
Telephone: 919 302 8070 e NC 28204
Telephone:
be performed, including the proposed uses
or site
brics
pment timeline
of residential space and sq. ft. of area protected by fire sprinkler
ontractors or design professionals
to applicant or Option to Purchase

GRAN	FREQUEST:
Project	Building Rehabilitation Incentive Grant
GRANT	ESTIMATES (CONTINUED):
Project	Residential Creation Incentive Grant
_	Fire Suppression Incentive Grant
SIGNA	
laws of Guidelin Lunders	y that all information provided in this application is accurate and that all work will be performed to meet the program guidelines, the the State of North Carolina, the standards of the Salisbury Land Development Ordinance, and the Salisbury Historic Design res (if applicable). Submission of this application does not constitute award of a grant or issuance of a permit.





"The Salisbury" Building

121 WEST COUNCIL ST

SALISBURY, NC

PROJECT OVERVIEW



"The Salisbury" building – circa 1928

Historic Tax Credit Project in Downtown Salisbury

Iron Horse Development (Josh Barnhardt) will lead the restoration of the 1920's Southern Bell concrete and steel building into a 12-unit apartment building with two commercial businesses in the basement.

Timeline

- Nov 2021 to Jan 2022: Demolition
- June 2022: 3rd floor apartment buildout complete
- July 2022: 2nd floor apartments complete August 2022: 3rd floor apartments complete
- September 2022: Entire building completed (basement)

Estimated Total Project Costs	\$3.65MM
General Contractor	Vertex Construction
Architect	The Bogle Firm
Designer	Carrie Frye Design

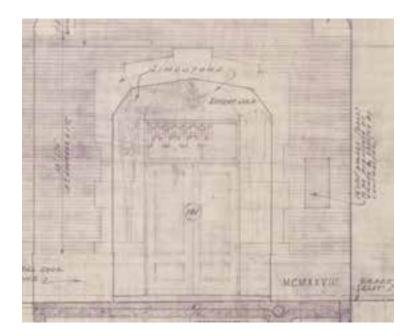
Key Facts

- ~18,900 Sq/Ft
- **Three Floors**
- **Full Basement**

HISTORY

The "Salisbury Building" was originally built in 1928 and is one of the areas most grand examples of art deco style.

Originally built as the Southern Bell Central Office, it is a steel and concrete building that has mostly been used as office space for the past 40 years.



· MAIN · CLNTRAL · OFFICE · BLDG · MARYE · ALGER · & · VINOUR + · SALISBURY · N. C. + TOL . THE -THERN-BLIL. TEL. C. TEL.CO · ATLANTA · GA ·

Designed by one of the most renowned firms in the South during the 1920's/30's, they designed similar buildings for Southern Bell in Atlanta, Charlotte, Winston Salem and Greensboro. The firm designed the Fox Theater in Atlanta the following year, their most well-known structure.

April, 1929

New Exchange Opened At Salisbury

Well Arranged Building Contains Modern Equipment

SOUTHERN TELEPHONE NEWS



Mayor Fisher throwing switch and placing first call. Seated-J. L. Fisher, Mayor, M. B. Speir, J. M. McCorkle, H. L. Jones, R. J. Everest, Mgr. S. P. U. Co.; C. R. Swinney. Standing-J. N. Northey, J. F. Moser, W. C. Garrett.

AMENITIES / FINISHES

- Six 1BR & Six 2BR units
- In-unit washer / dryers
- Fitness Room
- 12'-14' ceilings
- Granite countertops / Stainless Appliances
- Tiled showers/backsplash
- Elevator
- Climate-controlled storage in basement


Example Finishes To be Used - From "Lofts on Innes" Project



THE SALISBURY - INTERIORS



CURRENT STATE OF BUILDING - MINIMAL UPKEEP / 50% VACANCY



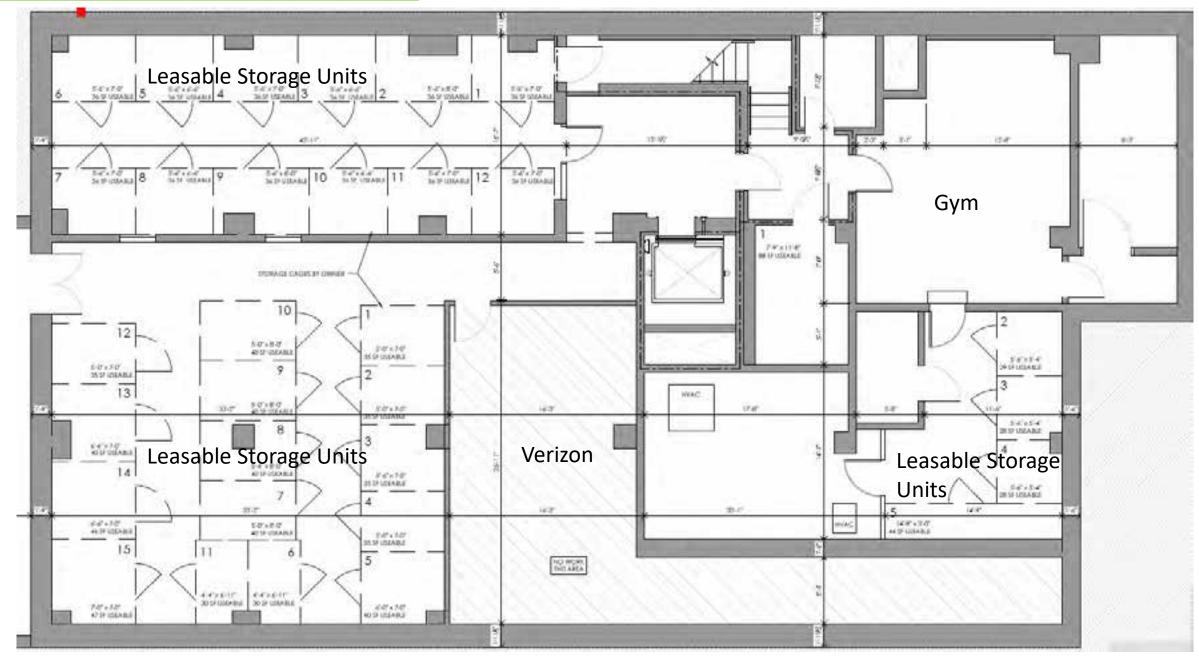
FUTURE FLOORPLANS – 1ST



FUTURE FLOORPLANS – 2ND AND 3RD FLOORS (SAME)



FUTURE FLOORPLANS - BASEMENT



- Impact and Visibility
 - While the "visibility" does not land on 100 or 200 block of Innes/Main, would argue there is significant impact with a halfvacant property being upfitted for residents on "100 block" of downtown
- Historic Status
 - Contributes to historic district (Historic Tax Credit Project)
 - Given the significant art deco influence, have already discussed and received positive feedback from planning that this structure would be strong contender for Historic Landmark status
- Fire Protection
 - Building is a standalone concrete and steel structure; sprinkler system is not required. Rubric penalizes building based on its construction material (wood construction would have dictated sprinkler)
- Street Level Activation
 - None at street. Activation of unused basement into new business (storage) and renegotiation to keep Verizon in building
- Publicly Visible Art
 - Art Deco inspired mural w/greenery on the rear; on later added brick addition surrounding fire escape stairs
- Green Building
 - White roof, smart thermostats, low pressure plumbing fixtures with water usage monitoring system, desiccant dehumidification system to reduce cooling in basement, motion sensor lighting for common areas, un-sealing windows in each apartment to make operational (fresh air), HEPA-grade filters for all HVAC systems, recycling/reuse of >75% of wood framing being removed, reuse of majority of metal ducting removed during demolition (cost save & green)
- Grant to Investment Ratio
 - \$150,000 / \$3,650,000 = .04

RESIDENTIAL PRODUCTION SCORING RUBRIC

Since the inception of the incentive grant program one of the key tenets has been to incent downtown residential. This project will be the largest, and most expensive, downtown residential renovation in decades.

- Number of Units
 - Ground Floor 4 units
 - 2^{nd} Floor 4 units
 - 3^{rd} Floor 4 units
- Affordability
 - Given significant costs to rehabilitate building, these will be market rate rents
- Fire Protection
 - Building is a standalone concrete and steel structure; sprinkler system is not required.

Salisbury City Council Agenda Item Request Form



Please Select Submission Category: Dublic Council Manager Staff

Requested Council Meeting Date: April 5, 2022

Name of Group(s) or Individual(s) Making Request: Community Planning Services

Name of Presenter(s): Hannah Jacobson, Planning Director

Requested Agenda Item: Council to consider a request from G2 Downtown Holdings, Inc. for a Downtown Revitalization Incentive Grant of up to \$120,000.00 to assist with a building rehabilitation and residential production project located at 133 South Main Street ("Bell Block").

Description of Requested Agenda Item:

This incentive grant is requested to assist in the production of seven (7) new apartments and the renovation of two (2) street-fronting commercial spaces. The first floor is where the Thread Shed is located; the remainder of the building has been vacant for decades. Initial phases of construction have already commenced. The total capital investment is estimated at \$2,400,000 which includes cost of restoration of historic features, and updating building systems including electrical, plumbing, fire suppression, and HVAC.

The applicant has separately sought Historic Tax Credits and has secured a Salisbury Paul Bruhn Grant for historic preservation in the amount of \$150,000.

The applicant is requesting a total Downtown Revitalization Incentive of \$120,000. The Review Committee assessed the application against the adopted scoring rubrics and in relationship to a projected overall incentive budget. The Review Committee felt the project met the objectives of the grant program, and recommends an award of \$91,500.

In reviewing this grant application, the Review Committee particularly noted the following benefits:

- The project is located at an intersection with high visibility and access to the Bell Tower Green Park;
- The building retains a high degree of historic integrity, which will be thoughtfully preserved;
- The project is converting space that has been underutilized over the course of several decades to create seven residential living opportunities; and
- The plan to install electric vehicle charging stations demonstrates a commitment to sustainability and sets a precedence for private development that should be continued.

Attachments: Xes No

Attachment A: Staff Report and Review Committee Scoring Matrix Attachment B: Staff Presentation Attachment C: Grant Application submitted by G2 Downtown Holdings

Action Requested of Council for Agenda Item:

Applicant's Request:

<u>Approve</u> a Downtown Revitalization Incentive Grant of up to <u>\$120,000.00</u> to assist with a building rehabilitation and residential production project located at 133 South Main Street ("Bell Block").

-OR-

Review Committee's Recommendation:

<u>Approve</u> a Downtown Revitalization Incentive Grant of up to <u>\$91,500.00</u> to assist with a building rehabilitation and residential production project located at 133 South Main Street ("Bell Block").

Contact Information for Group or Individual: Hannah Jacobson, Community Planning Services, (704) 638-5230, <u>hannah.jacobson@salisburync.gov</u>.

Consent Agenda (item requires no discussion and will be voted on by Council or removed from the consent agenda to the regular agenda)

Regular Agenda (item to be discussed and possibly voted on by Council)

FINANCE DEPARTMENT INFORMATION:

Finance Manager Signature

Department Head Signature

Budget Manager Signature

Approved

****All agenda items must be submitted at least 7 days before the requested Council meeting date***

For Use in Clerk's Office Only

Declined

Reason:



Historic Rehabilitation & Residential Production Project at 133 South Main Street

Overview: Downtown Salisbury Revitalization Incentives Program

The Downtown Salisbury Revitalization Incentives Program ("Downtown Incentives Program") was established by City Council in 2014 and revised in 2021 to promote economic growth within the Downtown Municipal District. It offers prospective developers a maximum grant package of \$175,000.00 in support of new construction and historic rehabilitation projects, with an emphasis on those that create new residential opportunities.

The Downtown Incentives Program is a package of four (3) grants, any or all of which may be utilized by a developer depending on the nature and scope of the project for which assistance is being requested:

- I. The **Building Renovation Incentive Grant** applies to projects that make permanent improvements to older, primarily historic properties and which promote their stabilization, preservation, and reuse. It covers 25% of eligible costs (up to \$50,000) to renovations and improvements, including improvements to the building shell, façade, and systems.
- II. The **Residential Creation Incentive Grant** applies to projects that make permanent improvements which promote the stabilization, preservation, and/or development of new residences, or renovations to existing, abandoned units that have been unoccupied for more than five (10) years. It offers \$10,000 per residential unit created or upgraded for projects that spend \$75 per gross sq. ft. to upfit residential space.
- III. The **Fire Suppression Incentive Grant** assists with the installation or expansion of back-alley fire lines capable of serving multiple buildings or, in the case of existing access to fire line, installation of a building sprinkler system. It covers 50% of fire line cost or \$2 per sq. ft. of sprinkler system installation (up to \$25,000).

Historic Rehabilitation & Residential Production Project at 133 South Main Street

Grant Request & Project Description

<u>G2 Downtown Holdings, Inc.</u> is requesting up to <u>\$120,000.00</u> through the Downtown Incentives Program to assist with a historic rehabilitation and residential production project at <u>133 South Main Street</u> ("Bell Block"). The incentive grant is requested to assist in the production of seven (7) new apartments and renovations to two (2) street-fronting commercial spaces. It would generate a projected <u>\$172,704</u> in city tax revenue and a projected MSD tax revenue of <u>\$42,240</u> over 10 years.

Grant Request Itemization

Total Request [†]	120,000.00
Building Renovation Incentive Grant	50,000.00
Residential Creation Incentive Grant	70,000.00
Fire Suppression Incentive Grant	NA

Review Committee Recommendation and Grant Scoring Rubric

On February 23, 2022 the DRI Review Committee assessed the request and scored the project against the rubrics adopted in the grant guidelines. *The Review Committee recommends a grant award of \$91,500.*

Building Rehabilitation					
Impact/Visibility	Possible Points	Awarded Points	Notes		
Primary entrance on 100 N. Main, 100 S. Main, 100 East Innes, 100 West Innes	5	5	Located in the 100 block of S Main		
Primary entrance on 200 N. Main, 200 S. Main, 200 East Innes, 200 West Innes	3		Located in the 100 block of 5 Main		
Historic Status	Possible Points	Awarded Points	Notes		
Designated Local Historic Landmark	10		Contributing Historia Descurse		
Individually listed on the National Register of Historic Places	5		Contributing Historic Resource		

District	3 Possible	3 Awarded				
Fire Protection	Points	Points	Notes			
	5 x the # of buildings					
Projects that commit to expanding the back-alley fire loop	that could					
system	be served by the		Plans to add sprinkler system			
	extension		i ians to and sprinner system			
Buildings that commit to installing new sprinkler system	5	5				
Street Level Activation	Possible Points	Awarded Points	Notes			
Restaurant spaces created/substantially rehabilitated	5 per		1 new retail space; 1 substantial			
Retail or entertainment spaces created or substantially rehabilitated	1 per	2	rehabbed			
Publicly Visible Art	Possible Points	Awarded Points	Notes			
Sculptures, murals or other permanent and visible art installations	3 per element	6	Ghost sign and sculpture			
Green Building	Possible Points	Awarded Points	Notes			
Green building element installed (examples: solar panels, white roof, green roof, cisterns)	3 per element	6	White roof; EV charging statio others listed			
Grant to Investment Ratio	Possible Points	Awarded Points	Notes			
Between .20 to .24	1					
Between .15 to .19	2					
Between .10 to .14	3					
Between .05 to .09	4		0.02050			
Between .01 to .04	5	5				
Less than .01	6					
Building Rehabilitation Total		32				
esidential Creation						
# of Units	Possible Points	Awarded Points	Notes			
Upper story units	2 per	12	Six upper story; one ground floor			
Ground floor units	1 per	1	residential unit			
Affordability	Possible Points	Awarded Points	Notes			
Units of housing offered at a rent affordable to a household earning 80% of the Area Median Income or less for an 8- year period	10 per	0	No committed affordable units			
Fire Protection	Possible Points	Awarded Points	Notes			
Projects that commit to expanding the back-alley fire loop system	5x the # of buildings that could be served by the extension		Sprinkler will be installed			
Buildings that commit to installing new sprinkler system	5	5				
Dunuings that commit to instaining new sprinkler system	-	-				
Residential Creation Total		18				

	Subjec	t Property	Projected Outcomes						
Address	133 South Main Street		 Seven (7) new apartments with upgraded building systems, increasing the residential capacity of downtown; 						
Historic Classification	Downtown Local Historic District		 Renovation of two (2) street-front commercial spaces, including space for the existing business; 						
Year Built	1898		 Installation of a fire suppression system, minimizing chance of catastrophic fire spreading and impacting multiple properties; 						
Tax Parcel ID	0105509		 Preservation of a historically and architecturally significant, c. 1890s commercial building at downtown gateway entrance; applicant also seeking Historic Tax Credits, which would ensure historic and architectural integrity 						
Market/Assessed Value	\$276,629 (2021)	Print Page Vision State	 of building after improvements; and Installation of green building features including a white roof as well as, electric vehicle charging stations Installation of public art, such as a sculpture and mural. 						

Model of City Revenue: 10-Year Horizon *													
	Fiscal Year	FY 22-23 (construction)	FY 23-24	FY 24-25	FY 25-26	FY 26-27	FY 27-28	FY 28-29	FY 29-30	FY 30-31	FY 31-32	FY 32-33	10 Year Sum
Total Capital Inv	\$ 2,400,000	\$ -	\$ 2,400,000	\$2,400,000	\$2,400,000	\$ 2,400,000	\$ 2,400,000	\$ 2,400,000	\$ 2,400,000	\$2,400,000	\$ 2,400,000	\$ 2,400,000	
City Tax Rate	0.7196%	0.7196%	0.7196%	0.7196%	0.7196%	0.7196%	0.7196%	0.7196%	0.7196%	0.7196%	0.7196%	0.7196%	
MSD Tax Rate	0.00176%	0.17600%	0.17600%	0.17600%	0.17600%	0.17600%	0.17600%	0.17600%	0.17600%	0.17600%	0.17600%	0.17600%	
City Tax Revenu	Local Taxable Capital Investment times City Tax	\$ -	\$ 17,270.40	\$17,270.40	\$17,270.40	\$ 17,270.40	\$ 17,270.40	\$ 17,270.40	\$ 17,270.40	\$17,270.40	\$ 17,270.40	\$ 17,270.40	\$ 172,704.00
MSD Revenue	Local Taxable Investment times MSD Tax	\$ -	\$ 4,224.00	\$ 4,224.00	\$ 4,224.00	\$ 4,224.00	\$ 4,224.00	\$ 4,224.00	\$ 4,224.00	\$ 4,224.00	\$ 4,224.00	\$ 4,224.00	\$ 42,240.00
* Tax rates subject to annual variation													